CITY OF O'FALLON

GARY L. GRAHAM		ALDERMAN			
Mayor		Gene McCoskey	Ward 1	Matt Smallheer	Ward 4
		Richie Meile	Ward 1	Michael Bennett	Ward 5
PHILIP A. GOODWIN	DAVID H. HURSEY	Jerry Albrecht	Ward 2	Courtney Marsh	Ward 5
City Clerk	City Treasurer	Robert Kueker	Ward 2	Ray Holden	Ward 6
		Jerry Mouser	Ward 3	Ned Drolet	Ward 6
Walter Denton		Kevin Hagarty	Ward 3	David Cozad	Ward 7
City Administrator		Herb Roach	Ward 4	Harlan Gerrish	Ward 7

CITY COUNCIL MEETING A G E N D A Monday, April 4, 2016 7:00 P.M. – Council Chambers

- I. CALL TO ORDER
- II. PLEDGE OF ALLEGIANCE
- III. ROLL CALL
- IV. APPROVAL OF MINUTES March 21, 2016
- V. PUBLIC HEARING None scheduled

VI. REPORTS

A. Residents of O'Fallon – This portion of the City Council meeting is reserved for any resident wishing to address Council. The Illinois Open Meetings Act (5 ILCS 120/1) mandates NO action shall be taken on matters not listed on this agenda, but Council may direct staff to address the topic or refer the matter to a committee. Please provide City Clerk with name & address; speak into microphone; limit presentation to 3 minutes; and avoid repetitious comments. Thank you.

B. Clerk's Report

- 1. Motion to approve the request from McKendree University to conduct a raffle for miscellaneous items on April 9, 2016 at the Knights of Columbus on Old Collinsville Road
- 2. Motion to approve the request from Ainad Arab Patrol Shriners to conduct a raffle on April 16, 2016 for miscellaneous items in a silent auction
- 3. Motion to approve the request from Laverna Evans PTO to conduct a raffle for an American Girl doll on April 15, 2016
- 4. Motion to approve the roadblock request from VFW Post 805 on April 23, 2016 from 8:00 a.m. 4:00 p.m. at the intersection of State and Lincoln pending supporting documentation and insurance

C. Mayor's Report

1. Welcome to the Scouts

2. Proclamation declaring the week of April 11, 2016 as National Telecommunicator Week

VII. RESOLUTIONS -

ITEM 1 – Resolution to declare a surplus of funds in the Special Tax Allocation Fund for the City's Tax Increment Financing Redevelopment Project Area (TIF District #3 Central Park) staff

ITEM 2 – Resolution authorizing the mayor to execute an agreement with Millennia Professional Services of Illinois, Ltd., for additional surveying and engineering services for East 2nd Street staff

ITEM 3 – Resolution authorizing the Mayor to execute an agreement with Horner & Shifrin for the design of the City Hall generator in an amount of \$12,500.00 staff

ITEM 4 – Resolution authorizing the Mayor to execute an agreement with George L. Crawford & Associates (d/b/a CBB) for the Old Vincennes Trail – Scott Troy Road – Borchers Lane intersection study (in an amount not to exceed \$7,250.00 staff

ITEM 5 –Resolution authorizing the mayor to execute an agreement with L. W. Contractors, Inc., for the West Washington Street sewer replacement project in an amount of \$169,738.00 based on the unit prices bid staff

ITEM 6 – Resolution authorizing the Mayor to execute an agreement with Volkert, Inc., for real estate appraisals limited to not to exceed \$50,000.00 in value for any separate task or work order staff

VIII. ORDINANCES

A. 1st reading -

ITEM 7 – Ord. budgeting for all corporate purposes of the City of O'Fallon, St. Clair County, Illinois for the fiscal year beginning May 1, 2016 and ending April 30, 2017 staff

ITEM 8 – Ord. approving the Final Plat of the Reserves of Timber Ridge – Phase 2A staff

ITEM 9 – Ord. approving the Final Plat of Illini Trails, 3rd Addition, Plat 1 staff

ITEM 10 – Ord. approving the Final Plat of Lake St. Ellen's Plaza staff

B. 2ND Reading – No 1st readings brought forward

IX. STANDING COMMITTEES

- 1. Community Development *Minutes attached* **Motion** to approve the Special Event request from Keller Farms, Inc. to operate a Sweet Corn Stand from June 15, 2016 through August 15, 2016
- 2. Public Works **Motion** to approve the two Communications Hub HVAC units from Bel-O in the amount of \$10,980

Motion to approve the purchase of three generators from Butler Supply in the amount of \$30,980.49

3. Public Safety

- 4. Finance and Administration *Minutes attached*a) **Motion** to approve Warrant #347 in the amount of \$570,768.62
- 5. Parks/Environment
- X. EXECUTIVE SESSION Occasionally, the Council may go into closed session in order to discuss such items covered under 5 ILCS 120/2 (b) which are as follows: Legal Matters; Purchase, Lease or Sale of Real Estate; Setting of a price for sale or lease of property owned by the public body; Employment/appointment matters; Business matters or Security/criminal matters and may possibly vote on such items after coming out of closed session.
- XI. ACTION TAKEN ON EXECUTIVE SESSION ITEMS
- XII. ADJOURNMENT

O'FALLON CITY COUNCIL MINUTES OF THE REGULAR COUNCIL MEETING DRAFT March 21, 2016

The regular meeting was called to order at 7:00 p.m. by Mayor Gary Graham who led the Council in "The Pledge of Allegiance."

Philip Goodwin, City Clerk, called the roll: Gene McCoskey, present; Richie Meile, present; Jerry Albrecht, present; Robert Kueker, present; Jerry Mouser, present; Kevin Hagarty, present; Herb Roach, present; Matthew Smallheer, present; Michael Bennett, present; Courtney Marsh, present; Ray Holden, present; Ned Drolet, present; David Cozad, present; Harlan Gerrish, present. A quorum was declared present.

APPROVAL OF MINUTES: Mayor Graham asked for approval of the minutes. Motion was made by J. Mouser and seconded by K. Hagarty to approve the minutes of March 7, 2016. All ayes. Motion carried.

PUBLIC HEARING – Mayor Graham opened the Public Hearing at 7:01 p.m. concerning an aannexation agreement with Michael and Laurie Phillips for approximately 1.297 acres located at 10537 Rieder Road, Lebanon. Mayor Graham called three times for public input, but no one came forward. The public hearing was closed at 7:02 p.m.

RESIDENTS: Mayor Graham asked if anyone wished to come forward to speak to the Council.

Charlie Pitts came forward to remind everyone that the school has a meeting Tuesday at 7:00 p.m. at Fulton Jr. High School on the proposed sales tax bond issue and whether the public approves placing it on the ballot next year.

REPORTS:

Clerk's Report: P. Goodwin read the following requests:

- 1. Request from the Rotary Clubs in O'Fallon to conduct a raffle from April 7th October 29, 2016 for a Chevrolet LTZ truck and other prizes
- 2. Request from the Dania Shrine Club to conduct a raffle from April 1 April 30, 2016 for a wheelbarrow of alcohol, electronic devices and various donated items
- 3. Request from O'Fallon Moose Lodge 2608 to conduct a raffle from March 22 April 30, 2016 for packages of meat
- 4. Request from Four Hearts Foundation, Inc. to conduct a raffle for a Split the Pot raffle on April 2, 2016

- 5. Request from the Women of the Moose 2281 to conduct a raffle on April 10, 2016 for a St. Louis Blues blanket
- 6. Request from the St. Clair County Extension & Educational Foundation to conduct a raffle for gardening supplies from May 1 June 4, 2016

Motion by M. Bennett and seconded by J. Mouser to approve the requests. All ayes. Motion carried.

<u>Mayor's Report:</u> Mayor Graham announced that this month's Southwestern Illinois Council of Mayors will hold their meeting at the Casino Queen in East St. Louis on Thursday, March 24th.

RESOLUTIONS: Mayor Graham asked for a motion for the resolutions on the agenda.

Motion by J. Albrecht and seconded by H. Gerrish to approve Item 1, a Resolution authorizing the Mayor to sign an annexation agreement with Michael and Laurie Phillips for 10537 Rieder Road.

ROLL CALL: McCoskey, aye; Meile, aye; Albrecht, aye; Kueker, aye; Mouser, aye; Hagarty, aye; Roach, aye; Smallheer, aye; Bennett, aye; Marsh, aye; Holden, aye; Drolet, aye; Cozad, aye; Gerrish, aye. Ayes – 14; Nos – 0. All ayes. Motion carried.

Motion by J. Albrecht and seconded by J. Mouser to approve Item 2, a Resolution authorizing the Mayor to enter into an intergovernmental agreement with the Village of Shiloh to provide radio communication and computer-aided dispatch for the law enforcement asset of the Village of Shiloh Police Department.

ROLL CALL: McCoskey, aye; Meile, aye; Albrecht, aye; Kueker, aye; Mouser, aye; Hagarty, aye; Roach, aye; Smallheer, aye; Bennett, aye; Marsh, aye; Holden, aye; Drolet, aye; Cozad, aye; Gerrish, aye. Ayes – 14; Nos – 0. All ayes. Motion carried.

Motion by J. Albrecht and seconded by J. Mouser to approve Item 3, a Resolution authorizing the Mayor to enter into an intergovernmental agreement with the Board of Education of O'Fallon Township High School District 203 that allows the City to establish a School Resource Officer Program as a joint cooperative effort for both the school district's Smiley Street Campus and Milburn School Road campus.

ROLL CALL: McCoskey, aye; Meile, aye; Albrecht, aye; Kueker, aye; Mouser, aye; Hagarty, aye; Roach, aye; Smallheer, aye; Bennett, aye; Marsh, aye; Holden, aye; Drolet, aye; Cozad, aye; Gerrish, aye. Ayes – 14; Nos – 0. All ayes. Motion carried.

Motion by J. Albrecht and seconded by J. Mouser to approve Item 4, a Resolution authorizing the Mayor to execute a contract with Information Technologies, Inc. (ITI) to deliver CAD, RMS, JMS and Mobile services.

ROLL CALL: McCoskey, aye; Meile, aye; Albrecht, aye; Kueker, aye; Mouser, aye; Hagarty, aye; Roach, aye; Smallheer, aye; Bennett, aye; Marsh, aye; Holden, aye; Drolet, aye; Cozad, aye; Gerrish, aye. Ayes – 14; Nos – 0. All ayes. Motion carried.

ORDINANCES:

1st Reading – No first reading ordinances.

2nd Reading -

Motion by J. Albrecht and seconded by J. Mouser to approve Item 5, an Ordinance amending Ord. 623, Zoning, development known as "CR Holland Commercial Real Estate Office" located at 718 West Highway 50.

ROLL CALL: McCoskey, aye; Meile, aye; Albrecht, aye; Kueker, aye; Mouser, aye; Hagarty, aye; Roach, aye; Smallheer, aye; Bennett, aye; Marsh, aye; Holden, aye; Drolet, aye; Cozad, aye; Gerrish, aye. Ayes – 14; Nos – 0. All ayes. Motion carried.

Motion by J. Albrecht and seconded by M. Bennett to approve Item 6, an Ordinance approving the transfer of Volume Cap in connection with private activity issues and related matters.

ROLL CALL: McCoskey, aye; Meile, aye; Albrecht, aye; Kueker, aye; Mouser, aye; Hagarty, aye; Roach, aye; Smallheer, aye; Bennett, aye; Marsh, aye; Holden, aye; Drolet, aye; Cozad, aye; Gerrish, aye. Ayes – 14; Nos – 0. All ayes. Motion carried.

STANDING COMMITTEES -

Community Development: Motion by J. Albrecht and seconded by J. Mouser to approve the Special Event requests for the following:

- a) Motion to approve the Special Event request from O'Fallon Parks & Recreation Summer Camp Campaign to erect signs from March 22 – May 2, 2016
- b) Motion to approve the Special Event request from Happy Day Tropical Sno to operate from 600 Southview Plaza and 6000 Old Collinsville Road from April 2016 through October 2016, with conditions

All ayes. Motion carried. J. Albrecht announced they will meet next Monday at 6:00 p.m. at the Public Safety Building.

Public Works: G. McCoskey stated the next meeting is March 28th at 7:00 p.m. at the Public Safety Building.

Public Safety: C. Marsh said they will meet April 11th at 5:00 p.m. at the Public Safety Building.

Finance/Administration: M. Bennett said Four Hearts Foundation is a non-profit organization that provides spay and neuter services. He mentioned that former alderman, Dennis Renner, is progressing from a health issue and is at Barnes Rehab.

He added they will meet next Monday at 5:00 p.m. to discuss the budget.

Motion by M. Bennett and seconded M. Smallheer to approve Warrant #346 in the amount of \$809,733.38.

ROLL CALL: McCoskey, aye; Meile, aye; Albrecht, aye; Kueker, aye; Mouser, aye; Hagarty, aye; Roach, aye; Smallheer, aye; Bennett, aye; Marsh, aye; Holden, aye; Drolet, aye; Cozad, aye; Gerrish, aye. Ayes – 14; Nos – 0. All ayes. Motion carried.

Parks and Environment: R. Holden said they will meet next month.

EXECUTIVE SESSION: Mayor Graham said the Council would go into closed session to discuss establishing a sale price for real estate. Motion by J. Mouser and seconded by K. Hagarty to go into closed session.

ROLL CALL: McCoskey, aye; Meile, aye; Albrecht, aye; Kueker, aye; Mouser, aye; Hagarty, aye; Roach, aye; Smallheer, aye; Bennett, aye; Marsh, aye; Holden, aye; Drolet, aye; Cozad, aye; Gerrish, aye. Ayes – 14; Nos – 0. All ayes. Motion carried.

The Council went into closed session at 7:16 p.m. and returned at 7:30 p.m.

Motion by M. Bennett and seconded by R. Kueker to allow the Mayor to negotiate with a prospective buyer for the purchase price of the old City Hall agreed upon by the Council.

ROLL CALL: McCoskey, aye; Meile, aye; Albrecht, aye; Kueker, aye; Mouser, aye; Hagarty, aye; Roach, aye; Smallheer, aye; Bennett, aye; Marsh, aye; Holden, aye; Drolet, aye; Cozad, aye; Gerrish, aye. Ayes – 14; Nos – 0. All ayes. Motion carried.

ADJOURNMENT: Motion by R. Kueker and seconded by C. Marsh to adjourn. All ayes. Motion carried.

K. Hagarty mentioned that J. Mouser and he are holding a Ward 3 Town Hall on April 19th. John West will be there to do a presentation on property tax.

The meeting was adjourned at 7:31 p.m.

Submitted by,

Philip A. Coodwin

Philip A. Goodwin City Clerk

Minutes recorded by Maryanne Fair, Deputy City Clerk Proper notice having been duly given



To: Mayor and City Council

From: Sandy Evans, Director of Finance

Walter Denton, City Administrator

Date: April 4, 2016

Subject: Resolution to Declare a Surplus of Funds in the Special Tax Allocation

Fund for the City's Tax Increment Financing Redevelopment Project Area-

TIF District #3- Central Park

List of committees that have reviewed: Finance and Administration

Background: This resolution is required by the Illinois Tax Increment Allocation Redevelopment Act when declaring a surplus (pass through). The pass-through amount of \$118,379.63 is sent to the County Collector who distributes this amount to the respective taxing districts in the same manner and proportion as the most recent distribution by the county collector to the affected districts of real property taxes from real property in the redevelopment project area. This amount represents the pass through amounts from the Menards and Central Park Retail redevelopment agreements.

Legal Considerations, if any: None

Budget Impact: None, Tax increment amount received through property tax paid, merely redistributing to appropriate taxing bodies.

Staff recommendation: Recommend approval.

CITY OF O'FALLON, ILLINOIS RESOLUTION 2016 -

A RESOLUTION TO DECLARE A SURPLUS OF FUNDS IN THE SPECIAL TAX ALLOCATION FUND FOR THE CITY'S TAX INCREMENT FINANCING REDEVELOPMENT PROJECT AREA (TIF DISTRICT #3 CENTRAL PARK)

WHEREAS, the City of O'Fallon declares that One Hundred Eighteen Thousand Three Hundred Seventy Nine Dollars and 63 Cents (\$118,379.63) is not required, pledged, earmarked, or otherwise designated for payment and securing of obligations and anticipated redevelopment project costs for TIF District No. 3; and

WHEREAS, that as soon as practical after the passage of this Resolution, the City Finance Director shall issue a check from the Special Tax Allocation Fund for TIF District No. 3- Central Park, payable to the St. Clair County Collector, with instructions to said Collector to distribute the surplus funds to the affected taxing districts pursuant to Section 11-74.4-7 of the Illinois Tax Increment Allocation Redevelopment Act (65 ILCS 5/11-74.4-1 et seq).

NOW, THEREFORE, BE IT RESOLVED BY THE CITY COUNCIL, OF THE CITY OF O'FALLON, ST. CLAIR COUNTY, ILLINOIS;

That the City of O'Fallon has authorized the Director of Finance to issue a check in the amount of \$118,379.63 to the St. Clair County Collector's office for payment of the surplus.

This Resolution shall become effective immediately upon its adoption by City Council.

Passed by the City Council this 4 th of April 2016.						

ATTEST:	Approved by the Mayor this 4th day					
(seal)	of April 2016.					
Philip A. Goodwin, City Clerk	Gary Graham, Mayor					



To: Mayor Graham and City Council

From: Jeff Taylor, Director of Public Works

Walter Denton, City Administrator

Date: April 4, 2016

Subject: RESOLUTION – Agreement with Millennia Professional Services of Illinois,

Ltd. for Additional Surveying & Engineering Services for East 2nd Street

List of committees that have reviewed: Public Works

Background: The pavement on 2nd Street between Lincoln and Vine is failing and in need of replacement. The road needs to be reconstructed and profiled to promote positive drainage. In addition, new storm sewer will need to be installed.

Legal Considerations, if any: None beyond that for obtaining professional engineering services.

Budget Impact: Funding was reserved in the FY17 Public Works Prop S Budget for design of the East Second Street improvements.

Staff recommendation: Staff recommends execution of the RESOLUTION in support of the additional surveying and preliminary engineering services contract with Millennia Professional Services of Illinois, Ltd., in the amount of \$54,150.00.

CITY OF O'FALLON, ILLINOIS RESOLUTION 2016 -

AUTHORIZING THE MAYOR TO EXECUTE AN AGREEMENT WITH MILLENNIA PROFESSIONAL SERVICES OF ILLINOIS, LTD., FOR ADDITIONAL SURVEYING AND ENGINEERING SERVICES FOR EAST 2ND STREET

WHEREAS, the City of O'Fallon, a municipal corporation, has a need for additional surveying and engineering services for improvement to 2nd Street between South Lincoln Avenue to Vine Street, and

WHEREAS, Millennia Professional Services of Illinois, LTD., can perform the services the City needs.

NOW, THEREFORE, BE IT RESOLVED BY THE MAYOR AND CITY COUNCIL OF THE CITY OF O'FALLON, ST. CLAIR COUNTY, ILLINOIS AS FOLLOWS:

That the City of O'Fallon authorizes its appropriate representatives to sign the Millennia Professional Services of Illinois, Ltd., agreement for surveying and preliminary engineering services of 2nd Street in an approximate amount of \$54,150.00.

ATTEST:	Approved:
Philip A. Goodwin, City Clerk	Gary L. Graham, Mayor

Passed and approved this 4th day of April 2016.



To: Mayor Graham and City Council

From: Jeff Taylor, Director of Public Works

Walter Denton, City Administrator

Date: April 4, 2016

Subject: RESOLUTION – Horner & Shifrin, Inc., – City Hall Generator

List of committees that have reviewed: Public Works.

Background: Staff presented a proposal from Horner & Shirfrin. Staff has money in the budget this year and additional money slated in FY17 for the installation. The proposal is to design a diesel fuel powered generator for City Hall. They will design and produce the specifications for bidding. The generator will be sized for 100% of the load from the building.

Legal Considerations, if any: Normal legal considerations when obtaining professional services.

Budget Impact: Engineering Services are available in the FY16 & FY17 Budget for this work.

Staff recommendation: Staff recommends acceptance of the proposal from Horner & Shifrin, Inc., in an amount of \$12,500.00.

CITY OF O'FALLON, ILLINOIS RESOLUTION 2016 -

AUTHORIZING THE MAYOR TO EXECUTE AN AGREEMENT WITH HORNER & SHIFRIN FOR THE DESIGN OF THE CITY HALL GENERATOR IN AN AMOUNT OF \$12,500.00

WHEREAS, the City of O'Fallon, a municipal corporation, has a need for electrical engineering services for the design of the City Hall Generator, and

WHEREAS, Horner & Shifrin has the expertise that the City needs to accomplish the design of the generator, and

NOW, THEREFORE, BE IT RESOLVED BY THE MAYOR AND CITY COUNCIL OF THE CITY OF O'FALLON, ST. CLAIR COUNTY, ILLINOIS AS FOLLOWS:

That the City of O'Fallon authorizes its appropriate representatives to execute the agreement with Horner & Shifrin for the design in an amount not to exceed \$12,500.00.

Passed and approved this 4th day of April 2016.

ATTEST: Approved:

Philip A. Goodwin, City Clerk Gary L. Graham, Mayor



To: Mayor Graham and City Council

From: Jeff Taylor, Director of Public Works

Walter, Denton, City Administrator

Date: April 4, 2016

Subject: RESOLUTION – Agreement for the of Old Vincennes Trail – Scott Troy Road

- Borchers intersection study with George L. Crawford & Associates (d/b/a

CBB).

List of committees that have reviewed: Public Works

Background: Last month residents spoke to the committee regarding congestion and long delays at this intersection. CBB would do an analysis of the intersection to identify and evaluate alternatives to alleviate congestion. Based on the findings staff would pursue possible funding through grants, etc. Staff would share the findings of the study with St. Clair County Roads & Bridges. The County has jurisdiction on Scott-Troy Road and would have to approve any changes to the intersection.

Legal Considerations, if any: None beyond that for obtaining professional engineering services.

Budget Impact: Funding would be absorbed into the FY17 streets budget to cover the engineering study costs.

Staff recommendation: Staff recommends execution of the RESOLUTION for support of engineering design services contract with CBB, in an amount of \$7,250.00.

CITY OF O'FALLON, ILLINOIS RESOLUTION 2016 -

AUTHORIZING THE MAYOR TO EXECUTE AN AGREEMENT WITH GEORGE L. CRAWFORD & ASSOCIATES (D/B/A CBB) FOR THE OLD VINCENNES TRAIL – SCOTT TROY ROAD – BORCHERS LANE INTERSECTION STUDY (IN AN AMOUNT NOT TO EXCEED \$7,250.00

WHEREAS, the City of O'Fallon, a municipal corporation, has a need for engineering services to evaluate the intersection of Old Vincennes Trail – Scott Troy Road – Borchers Lane Intersection Study, and

WHEREAS, CBB has the expertise to perform the services the City needs,

Passed and approved this 4th day of April 2016.

NOW, THEREFORE, BE IT RESOLVED BY THE MAYOR AND CITY COUNCIL OF THE CITY OF O'FALLON, ST. CLAIR COUNTY, ILLINOIS AS FOLLOWS:

That the City of O'Fallon authorizes its appropriate representatives to sign the CBB agreement for the evaluation of Old Vincennes Trail – Scott Troy Road – Borchers Lane Intersection Study, and in an amount not to exceed \$7,250.00.

ATTEST:	Approved:	
Philip A. Goodwin, City Clerk	Gary L. Graham, Mayor	_



To: Mayor Graham and City Council

From: Jeff Taylor, Director of Public Works

Walter Denton, City Administrator

Date: April 4, 2016

Subject: RESOLUTION – L W Contractors, Inc. – West Washington

List of committees that have reviewed: Public Works.

Background: The sanitary sewer main located along the back of the properties on West Washington Street is reaching the end of its lifespan. Also, the location of the current main is in an extremely close proximity to the residences; making any sewer main repairs that would need to be made challenging. The City is proposing to replace the ageing existing sewer main and relocating the line from its current location to a more conducive location for all concerned.

Legal Considerations, if any: Normal legal considerations when obtaining professional services.

Budget Impact: Funding is being reserved in the FY17 Sanitary Sewer Budget for the construction of the sanitary sewer main.

Staff recommendation: Staff recommends executing the contract for the sanitary sewer replacement with L W Contractors, Inc., in an amount of \$169,738.00.

CITY OF O'FALLON, ILLINOIS RESOLUTION 2016 -

AUTHORIZING THE MAYOR TO EXECUTE AN AGREEMENT WITH L W CONTRACTORS, INC., FOR THE WEST WASHINGTON STREET SEWER REPLACEMENT PROJECT IN AN AMOUNT OF \$169,738.00, BASED ON THE UNIT PRICES BID

WHEREAS, the City of O'Fallon, a municipal corporation, requires extending a water main to serve an expanding area, and

WHEREAS, L W Contractors, Inc. was the qualifying low bidder for the replacement.

NOW, THEREFORE, BE IT RESOLVED BY THE MAYOR AND CITY COUNCIL OF THE CITY OF O'FALLON, ST. CLAIR COUNTY, ILLINOIS, AS FOLLOWS:

That the City of O'Fallon authorizes its appropriate representatives to sign an agreement with L W Contractors, Inc., for the West Washington Street Sewer Replacement, in the amount of \$169,738.00 based on unit prices and quantities that were bid by all competing contractors.

Passed and approved this 4^{tht} day of April 2016.

ATTEST: Approved:

Philip A. Goodwin, City Clerk Gary L. Graham, Mayor



To: Mayor Graham and City Council

From: Jeff Taylor, Director of Public Works

Walter Denton, City Administrator

Date: April 4, 2016

Subject: RESOLUTION – Volkert, Inc., General Agreement for Real Estate Appraisals

as Assigned

List of Committees that have reviewed: Public Works

Background: A general agreement for services in place to cover the relationship between the local Volkert office and the City for real estate appraisals required by IDOT for federally funded grant projects. The agreement is a shell contract under which task order or work order-type projects will be carried out, each with their own financial limits. Basically, staff uses two consulting firms for IDOT ROW real estate functions and appraisals. The firms must have IDOT-registered real estate appraisers for any projects involving federal or state funding. This agreement forms the basis for activities whose particular scopes are defined by the Task Orders or Work Orders on an as needed basis.

Legal Considerations, if any: None, beyond normal consideration when contracting for professional services.

Budget Impact: Appraisals are ordered for Streets projects. Every fiscal year funds are set aside in Public Works' Streets Budget for anticipated appraisals.

Staff recommendation: Staff recommends acceptance of the Volkert, Inc., agreement that limits in one task order to an amount not to exceed \$50,000.00.

CITY OF O'FALLON, ILLINOIS RESOLUTION 2016 -

AUTHORIZING THE MAYOR TO EXECUTE AN AGREEMENT WITH VOLKERT, INC., FOR REAL ESTATE APPRAISALS LIMITED TO NOT TO EXCEED \$50,000.00 IN VALUE FOR ANY SEPARATE TASK OR WORK ORDER

WHEREAS, the City of O'Fallon, a municipal corporation, has a need for real estate appraisal services, and

WHEREAS, Volkert, Inc., has the expertise to perform the services the City needs,

NOW, THEREFORE, BE IT RESOLVED BY THE MAYOR AND CITY COUNCIL OF THE CITY OF O'FALLON, ST. CLAIR COUNTY, ILLINOIS AS FOLLOWS:

That the City of O'Fallon authorizes its appropriate representatives to sign the general agreement contract with Volkert, Inc., for the professional services needed in an amount not to exceed \$50,000.00 for any separate work order.

Philip A. Goodwin, City Clerk

Approved this 4th day of April 2016.

Approved:

Gary L. Graham, Mayor



To: Mayor Graham and City Council

From: Sandy Evans, Finance Director

Walter Denton, City Administrator

Date: April 4, 2016

Subject: FY2016-17 Annual Budget

List of committees that have reviewed: All committees were briefed by the Director assigned to each committee. At the March 28 Finance and Administration Committee, a motion was approved (by 4-3 vote) to move to the full City Council that the budget be adjusted to reallocate 25% of the video gaming revenue to Police and 75% to Streets and reduce the transfer to the Strategic Plan Fund by \$50,000 (which is the amount budgeted for video gaming revenue).

Background: The annual budget must be passed before the start of the fiscal year by municipalities that have adopted the Optional Budget Officer system (65 ILCS 5/8-2-9.1 through 8-2-9.10). The annual appropriation or budget including an estimate of revenues, anticipated to be received by the municipality in the following fiscal year must be filed with the county clerk within 30 days of the adoption of the budget. The City Council has received the draft budgets and they have been posted on the City's website.

Legal Considerations, if any: None if passed before the start of the next year.

Budget Impact: This budget reflects expenditures in all funds of \$67,712,710. The budget is balanced with current revenue and expenditures and is a decrease of approximately 11% compared to last year's budget. The reason for the large decrease is due to the reduced spending in the TIF fund, in particular the \$10 million allocated for the St. Elizabeth's Hospital mine remediation and associated projects.

Staff recommendation: Approval. If the City Council would like to adjust the budget to include the reallocation considered by the Finance and Administration Committee, then an amendment will have to be made to that effect.

CITY	OF O'l	FALLON	, ILLINOIS
ORDI	NANC	E NO.	

AN ORDINANCE BUDGETING FOR ALL CORPORATE PURPOSES OF THE CITY OF O'FALLON, ST. CLAIR COUNTY, ILLINOIS FOR THE FISCAL YEAR BEGINNING MAY 1, 2016 AND ENDING APRIL 30, 2017

WHEREAS, the City of O'Fallon, St. Clair County, Illinois by Ordinance 1945 dated September, 1997 established a Budget Officer as provided for in the Illinois Compiled Statutes (ILS) Section 8-2-9.1 and Section 8-2-9.2 through 8-2-9.10 and referenced ILS require an annual budget passed by the corporate authorities in lieu of the annual appropriation ordinance; and

WHEREAS, the City of O'Fallon anticipates expenditures for departments as shown by Exhibit A, attached hereto and incorporated by reference herein; and

WHEREAS, the City of O'Fallon has prepared a 2016/2017 Annual Budget showing expense and revenues for the fiscal years 2013, 2014, 2015, 2016 and budget for 2017, as shown by Exhibit B, attached hereto and incorporated be reference herein.

NOW, THEREFORE, BE IT ORDAINED BY THE MAYOR AND CITY COUNCIL OF THE CITY OF O'FALLON, ST. CLAIR COUNTY, ILLINOIS AS FOLLOWS:

<u>Section 1</u>. That the amounts hereinafter set forth, or so much thereof as may be necessary to defray all expenses and liabilities of this municipality be and the same hereby appropriated and budget for the corporate purposes of the City of O'Fallon, Illinois as hereinafter specified for the fiscal year beginning May 1, 2016 and ending April 30, 2017.

Section 2. That the budget herein made for any purpose shall be regarded as the maximum amounts to be expended under the respective accounts and shall not be construed as a commitment, agreement, obligation or liability of the City of O'Fallon.

Section 3. That the amounts appropriated for each object and purpose shall be designated in Exhibit A.

<u>Section 4</u>. That if any section, subdivision or sentence of this ordinance shall for any reason be held invalid or found unconstitutional such decision shall not affect the validity of the remaining portions of this ordinance.

<u>Section 5</u>. That a certified copy of this ordinance shall be filed within thirty (30) days after adoption.

Upon its passage and approval, this Ordinance shall be in full force and effect ten (10) days after its publication in pamphlet form as required by law.

Passed by the	City Council this day of _	2016.
*****	*******	
ATTEST:	Approved by the Mayor th of April 2016.	is day
(seal)		
Phillip A. Goodwin, City Clerk	Gary L. Graham, Mayor	
Timip II. Goodwin, City Clerk	Gury E. Granam, Mayor	

CALL:	McCoskey	Meile	Albrecht	Kueker	Mouser	Hagarty	Koach	TOTALS
Aye								
Nay								
Absent								

ROLL CALL:	Smallheer	Bennett	Marsh	Holden	Drolet	Cozad	Gerrish	SUB TOTALS	SUM OF TOTALS
Aye									
Nay									
Absent									

AFFIDAVIT

STATE OF ILLINOIS)
STATE OF ILLINOIS)) ss COUNTY OF ST. CLAIR)
BE IT ACKNOWLEDGED, that I, Philip A. Goodwin, duly qualified City Clerk of the City
of O'Fallon, Illinois and as such Official, I am the keeper of the records and files of the Municipality
and the Corporate Authorities and as the City Clerk, I do affirm that Ordinance passed
on the day of April 2016 "AN ORDINANCE BUDGETING FOR ALL
CORPORATE PURPOSES FOR THE FISCAL YEAR BEGINNING MAY 1, 2016 AND
ENDING APRIL 30, 2017" was published in pamphlet form by the authority of the Mayor and City
Council of the City of O'Fallon, Illinois.
IN WITNESS WHEREOF, I hereunto affix my official signature and the Official Seal of the
City of O'Fallon, Illinois, this day of 2016.
(SEAL)
Philip A. Goodwin, City Clerk



To: Mayor Graham and City Council

From: Ted Shekell, Community Development Director

Walter Denton, City Administrator

Date: April 4, 2016

Subject: Reserves of Timber Ridge, Phase 2A Final Plat (1st Reading)

List of committees that have reviewed: At the March 28, 2016 Community Development Committee meeting, the committee reviewed the final plat. The committee discussed the final plat and recommended approval with a vote of 4-0.

Background

The applicant, Reserves of Timber Ridge, LLC, is proposing Final Plat, Phase 2A, consisting of 26 single-family homes on 18.19 acres. This is Phase 2A of a larger, 102.65 acre development located approximately 0.4-mile north of the Simmons Road and Kyle Road intersection. The applicant is proposing to ultimately develop 157 single-family lots with lots ranging from 11,250 square feet to 334,000 square feet (7.66 acres) in size. A total of 6.56 acres of open space, designated within four outlots, consisting of area near the entrance and detention and riparian areas, will be provided at build-out.

The subdivision will contain a collector street which will ultimately connect Simmons Road to the east and Pausch Road to the west. The collector street which is the access to Simmons has 60-foot right-of-way with 37 feet of pavement back of curb to back of curb. All other streets within the subdivision consist of 54-foot right-of-way with 30 feet of pavement back of curb to back of curb. Sidewalks have been incorporated into the preliminary plat on both sides of the street.

Legal Considerations, if any: None

Budget Impact: There will be an annexation fee paid to the City of \$2,250 per lot and a fee of \$865 per lot will be paid to the City by the developer as a fee in lieu of park land.

Staff Recommendation: Community Development and Public Work staff recommends the Phase 2A Final Plat for approval, subject to final review of the improvements plans.

CITY OF O'FALLON, ILLINOIS	
ORDINANCE NO.	

AN ORDINANCE APPROVAL THE FINAL PLAT OF THE RESERVES OF TIMBER RIDGE – PHASE 2A

WHEREAS, the City of O'Fallon Community Development and Public Work Departments have reviewed and subsequently recommend the Final Plat and associated improvement plans for the Reserves of Timber Ridge subdivision; and

WHEREAS, on March 28, 2016, the Community Development Committee of the City Council reviewed the final plat and recommended approval with a vote of 4-0; and

WHEREAS, the City Council has reviewed the Final Plat and finds it acceptable and to the public benefit.

NOW, THEREFORE, BE IT ORDAINED BY THE MAYOR AND CITY COUNCIL OF THE CITY OF O'FALLON, ST. CLAIR COUNTY, ILLINOIS AS FOLLOWS:

Section 1. That the final plat of the Reserves of Timber Ridge Subdivision, Phase 2A attached hereto as Exhibit A, be accepted and approved.

Section 2. That the City Clerk be and is hereby directed to file with the Recorder of Deeds of St. Clair County, Illinois, a copy of this Ordinance, along with a copy of the plat. The recording expense shall be borne by the person(s) requesting approval of the plat.

Upon its passage and approval, this Ordinance shall be in full force and effect ten (10) days after its publication in pamphlet form as required by law.

	Passed by the City Council this	day of	2016.	
	********	·****		
ATTEST:	Ap	oproved by the Ma	ayor this	_ day
(seal)	of		2016.	
Philip A. Goodwin,	City Clerk Ga	ary L. Graham, M	ayor	

ROLL	Roach	Bennett	Marsh	Smallheer	Holden	Cozad	Gerrish	SUB	SUM OF
CALL:								TOTALS	TOTALS
Aye									
Nay									
Absont									

Mouser

Hagarty

Drolet

SUB TOTALS

ROLL CALL:

Aye Nay Absent McCoskey

Meile

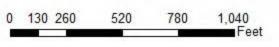
Kueker

Albrecht

S16-01: Reserves of Timber Ridge - Phase 2A Final Plat Phase 2A MMBERRIOGE VENCED Phase 1

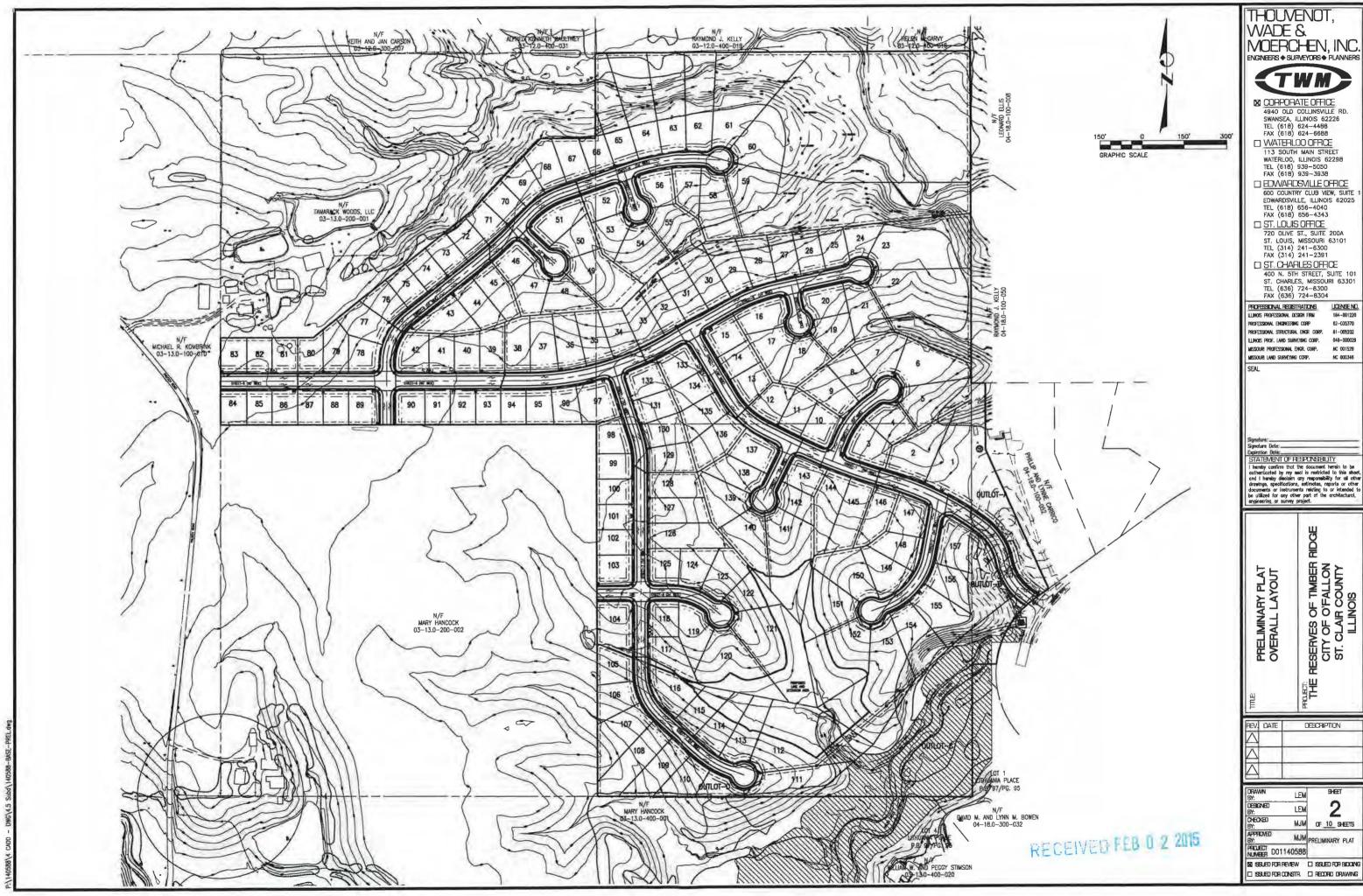


Subject Property









REV. DATE	DESCRIPTION
Δ	

I, EDGAR M. BARNAL, A PROFESSIONAL LAND SURVEYOR, LICENSED UNDER THE STATE OF ILLINOIS, DO HEREBY CERTIFY THAT "THOUVENOT, WADE & MOERCHEN, INC." HAS SURVEYED AND PLATTED THE ABOVE DESCRIBED PROPERTY. ALL REQUIRED MONUMENTS HAVE BEEN INSTALLED OR WILL BE INSTALLED. ALL DIMENSIONS AND OTHER ESSENTIAL INFORMATION REQUIRED BY THE RESOLUTION REGULATING THE PLATTING OF LAND INTO SUBDIVISIONS ADOPTED BY THE CITY OF O'FALLON, HAVE BEEN COMPLIED WITH, I ALSO HEREBY CERTIFY THAT THE PARCEL INCLUDED WITHIN THIS PLAT IS LOCATED WITHIN "ZONE X, A, & AE" AS DELINEATED BY THE OFFICIAL FLOOD PLAIN MAPS 17163C0206D AND 17163C0206D EFFECTIVE DATE NOVEMBER 5, 2003. NO GUARANTEE IS IMPLIED THAT THE PROPERTY ENCOMPASSED BY THIS PLAT IS NOT SUBJECT TO FLOODING.

EDGAR M. BARNAL, I.P.L.S. #2750

DATED THIS _____, 2016

I, DENNY BLUMBERG, MEMBER, RESERVES OF TIMBER RIDGE, LLC DO HEREBY ACKNOWLEDGE THIS PLAT TO BE MY FREE AND VOLUNTARY ACT, I DEDICATE THE EASEMENTS AND ROADWAYS SHOWN THEREON FOR THE CONSTRUCTION AND MAINTENANCE OF STREETS, PRIVATE AND PUBLIC UTILITY SERVICES, DRAINAGE AND SIDEWALKS. I ALSO DEDICATE WITH THIS PLAT ALL OF THE LAKE AND DAM MAINTENANCE AND ACCESS AND DRAINAGE EASEMENT INSIDE PHASE 1 AND INSIDE THE AREA SHOWN AS FUTURE DEVELOPMENT. THE BUILDING LINES SHOWN THEREON ARE THE BUILDING LINES TO BE REFERENCED TO ON ALL FUTURE CONVEYANCES IN THIS SUBDIVISION. THE OUTLOTS AND THE MONUMENT SIGN & SIGN EASEMENT SHOWN HEREIN ARE TO BE OWNED AND MAINTAINED BY THE HOMEOWNERS ASSOCIATION OF THE RESERVES OF TIMBER RIDGE. THE LAKE AND DAM AND ITS MAINTENANCE AND ACCESS EASEMENT SHALL BE PLACED UNDER THE OWNERSHIP OF THOSE HOMEOWNERS WHOSE LOTS DIRECTLY ADJOIN THE LAKE AND DAM.

MEMBER, RESERVES OF TI	MBER RIDGE, LLC			
STATE OF ILLINOIS)	\ cc			
ST. CLAIR COUNTY)) SS			
BLUMBERG, MEMBER, RESE	RVES OF TIMBER RIDGE, L	LC PERSONALLY KNOW!	THE STATE AFORESAID, DO HI N TO ME TO BE THE SAME PE ' ACT FOR THE USES AND PU	RSON WHOSE NAME IS
GIVEN UNDER MY HAND A	ND NOTORIAL SEAL THIS _	DAY OF	, 2016.	
MY COMMISSION EXPIRES:		ta anna gara anna gara anna gara		
NOTARY RUBUS		· · · · · · · · · · · · · · · · · · ·		
NOTARY PUBLIC				

ON	THIS	DAY OF	, 2016.		
CITY	CLERK			CITY MAYOR	,

HEREIN WAS DULY PRESENTED TO THE CITY COUNCIL AND APPROVED AT A MEETING OF THE SAME HELD

I. GARY GRAHAM, MAYOR OF THE CITY OF O'FALLON, DO HEREBY CERTIFY THAT THIS PLAT SHOWN

I, THE UNDERSIGNED, 911 COORDINATOR OF ST. CLAIR COUNTY, ILLINOIS, DO HEREBY APPROVE THIS PLAT AS TO STREET NAMES AND ADDRESSES.

911 COORDINATOR

ST. CLAIR COUNTY, ILLINOIS

SIGNATURE

APPROVED	BY	MAPPING	AND	PLATTING	THIS	 DAY	OF	 2016.	

STATE OF ILLINOIS)) SS
ST. CLAIR COUNTY)) 33

I, THE UNDERSIGNED, COUNTY CLERK OF ST. CLAIR COUNTY, ILLINOIS, DO CERTIFY THAT I HAVE EXAMINED THE PLAT AND I HAVE SEARCHED THE RECORDS OF MY OFFICE TO ASCERTAIN WHETHER ALL REDEEMABLE SALES FOR UNPAID TAXES OR SPECIAL ASSESSMENTS HAVE BEEN PAID AS REQUIRED BY LAW UPON ALL OF THE PROPERTY EMBRACED WITHIN SAID PLAT, AND I DO HEREBY CERTIFY THAT I FIND NO REDEEMABLE TAX SALES OR UNPAID FORFEITED TAXES AGAINST ANY OF THE REAL ESTATE INCLUDED IN THIS PLAT AND I DO HEREBY APPROVE THIS PLAT FOR ASSESSMENT PURPOSES.

WITNESS WHEREOF I	HAVE SET MY	HAND AND SEAL	OF THIS OFFICE THIS	DAY OF, 2016.

HIS	SUBDIVISION IS SUBJECT	TO THE CONDITIONS AND	RESTRICTIONS RECORDED IN AN	I INDENTURE OF TRUST AND	RESTRICTIONS FILED IN
ากห	PAGES	AS DOCUMENT NO	IN THE RECORDER'S OFFICE	F ST CLAIR COUNTY ILLINO	IS ·

CLERK OF ST. CLAIR COUNTY

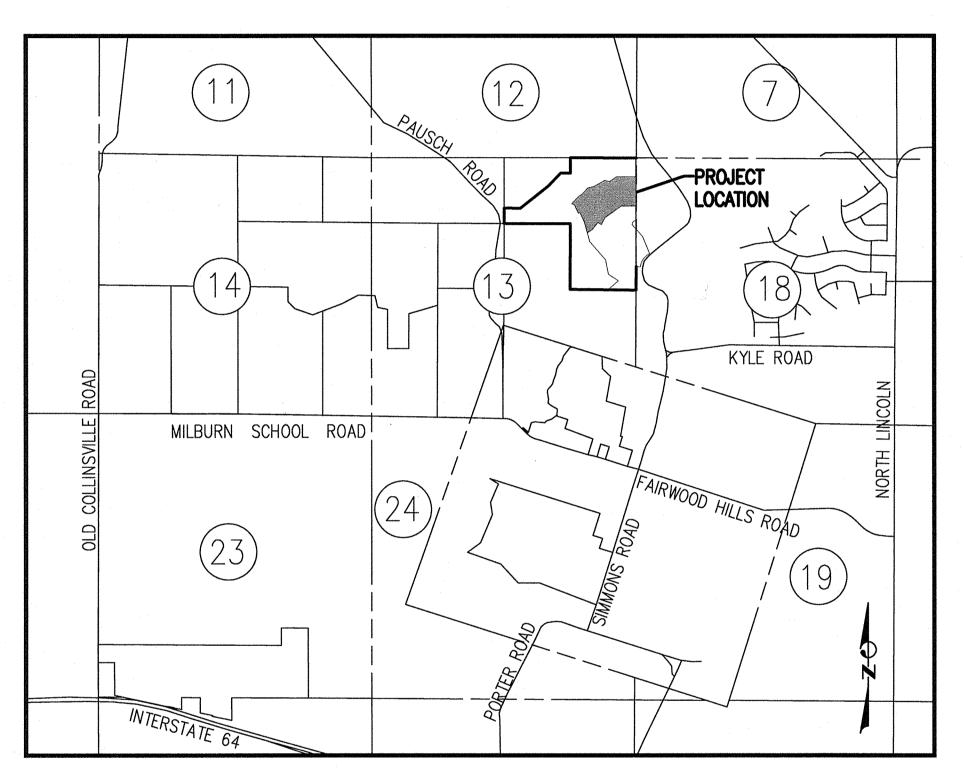
FINAL PLAT

THE RESERVES OF TIMBER RIDGE - PHASE 2A

BEING PART OF THE NORTHEAST QUARTER OF SECTION 13, TOWNSHIP 2 NORTH, RANGE 8 WEST AND THE NORTHWEST QUARTER OF SECTION 18, TOWNSHIP 2 NORTH, RANGE 7 WEST OF THE THIRD PRINCIPAL MERIDIAN. COUNTY OF ST. CLAIR, STATE OF ILLINOIS

> OWNER/DEVELOPER RESERVES OF TIMBER RIDGE, LLC. 1306 ARBOR GREEN TRAIL O'FALLON, ILLINOIS 62269 (618) 624-3250

ENGINEER/SURVEYOR THOUVENOT, WADE & MOERCHEN, INC. 4940 OLD COLLINSVILLE ROAD SWANSEA, ILLINOIS 62226 (618) 624-4488



LOCATION MAP NOT TO SCALE

LOT NUMBER		
12	535.00	DAYLIGHT
13	538.00	DAYLIGHT
14	541.00	INGRADE
15	546.00	INGRADE
16	544.00	INGRADE
17	538.00	DAYLIGHT
18	532.00	WALKOUT
19	530.00	WALKOUT
20	535.00	WALKOUT
21	530.00	WALKOUT
22	530.00	WALKOUT
23	537.00	INGRADE
24	530.00	INGRADE
25	530.00	DAYLIGHT
26	535.00	DAYLIGHT
27	530.00	WALKOUT
28	530.00	WALKOUT
29	535.00	WALKOUT
30	535.00	WALKOUT
31	535.00	WALKOUT
32	535.00	WALKOUT
33	535.00	WALKOUT
133	538.00	WALKOUT
134	537.00	WALKOUT
135	536.00	WALKOUT
136	533.00	WALKOUT

LEGEND

OTHERWISE NOTED)

— 25' BUILDING SETBACK LINE UNLESS OTHERWISE NOTED.

— — — — — DRAINAGE AND UTILITY EASEMENT LINE SHALL BE 15' WIDE AND ADJACENT TO STREETS UNLESS OTHERWISE NOTED. DRAINAGE AND UTILITY EASEMENTS ADJACENT TO REAR LOT LINES SHALL BE 10' WIDE UNLESS OTHERWISE NOTED.

---- LAKE AND DAM MAINTENANCE, ACCESS, AND DRAINAGE EASEMENT

STREET ADDRESS

FOUND STONE SET IRON PIN

SET CONCRETE MONUMENT

1.69 ACRES

1.97 ACRES

SCHOOL DISTRICT: O'FALLON DISTRICT 90

GROSS AREA OF SUBDIVISION: 18.19 ACRES

NET AREA OF SUBDIVISION: 14.53 ACRES

AREA IN OUTLOTS:

AREA IN STREET:

O'FALLON DISTRICT 203

ZONING DISTRICT CLASSIFICATION: CITY OF O'FALLON SR-1B

ALL EASEMENTS SHOWN HEREON ARE DEDICATED FOR PRIVATE AND PUBLIC UTILITIES AND FOR DRAINAGE.

IRON PINS SHALL BE SET AT ALL LOT CORNERS, P.C.'s, P.T.'s.

MINIMUM FIRST FLOOR ELEVATION OF EACH BUILDING SHALL BE ONE-AND-A-HALF (1.5) FEET ABOVE THE STREET CENTERLINE ELEVATION. THE ELEVATION SHALL BE MEASURED AT THE CENTER OF THE LOT FRONTAGE AND FOR CORNER LOTS, THE HIGHEST STREET ELEVATION SHALL GOVERN. ALL DRIVEWAYS AT THE RIGHT-OF-WAY LINE SHALL BE A MINIMUM OF SIX (6) INCHES ABOVE THE STREET CENTERLINE ELEVATION. SHOULD THESE REQUIREMENTS BE DIFFICULT TO MEET, OR SHOULD A WALKOUT BASEMENT OR PARTIALLY EXPOSED BASEMENT BE DESIRABLE, THE OWNER SHALL RETAIN AN ENGINEER TO DETERMINE THE MINIMUM ELEVATIONS AND/OR PROPER GRADING TO PREVENT DAMAGE FROM STORM WATER.

ALL BUILDINGS SHALL BE REQUIRED TO BE SUPPORTED BY UNDISTURBED SOIL MEETING COMPACTION REQUIREMENTS AS SET FORTH IN THE CITY OF O'FALLON'S BUILDING CODE. SHOULD THIS REQUIREMENT BE DIFFICULT TO MEET, THE BUILDING OWNER SHALL RETAIN AN ENGINEER TO DETERMINE THE SUITABILITY OF THE SOIL FOR BUILDING PURPOSES.

ALL EASEMENTS SHALL BE MAINTAINED BY THE LOT OWNER OR HOMEOWNERS ASSOCIATION. ALL IMPROVEMENTS LOCATED OUTSIDE OF R.O.W. SHALL BE THE RESPONSIBILITY OF THE HOMEOWNERS ASSOCIATION OR THE LOT OWNER.

NO UTILITY BOXES SHALL BE INSTALLED IN OVERLAND FLOW PATHS.

I DO HEREBY CERTIFY THAT THE FOLLOWING AGENCIES WERE PROPERLY NOTIFIED AND APPROVED THIS PROJECT. IHPA-ARCHAEOLOGICAL IDNR-DWR-STREAM HYDRAULICS SCS-LAND USE USACE-CLEAN WATER ACT STREAM HYDRAULICS

IEPA-STORM WATER PERMIT USDA-PRIME FARM LAND

MARSHA J. MALLER REGISTERED PROFESSIONAL ENGINEER OF ILLINOIS NO. 51334

LEGAL DESCRIPTION:

PART OF THE NORTHEAST QUARTER OF SECTION 13, TOWNSHIP 2 NORTH, RANGE 8 WEST OF THE THIRD PRINCIPAL MERIDIAN, CITY OF O'FALLON, COUNTY OF ST. CLAIR, STATE OF ILLINOIS AND BEING MORE PARTICULARLY DESCRIBED AS FOLLOWS:

COMMENCING A STONE AT THE NORTHEAST CORNER OF SAID SECTION 13: THENCE SOUTH 00 DEGREES 01 MINUTES 18 SECONDS EAST. ON THE EAST LINE OF SAID NORTHEAST QUARTER. 370.91 FEET TO THE POINT OF BEGINNING.

FROM SAID POINT OF BEGINNING; THENCE CONTINUING SOUTH OO DEGREES 01 MINUTES 18 SECONDS EAST, ON THE EAST LINE OF SAID NORTHEAST QUARTER, 588.34 FEET TO THE NORTHEAST CORNER OF LOT 6 OF THE RESERVES OF TIMBER RIDGE PHASE 1, REFERENCE BEING HAD TO THE PLAT THEREOF IN THE ST. CLAIR COUNTY RECORDER'S OFFICE IN DOCUMENT NUMBER A02478298; THENCE ON THE NORTHERLY, NORTHEASTERLY AND NORTHWESTERLY LINES OF SAID THE RESERVES OF TIMBER RIDGE THE FOLLOWING SEVEN (7) COURSES AND DISTANCES; 1.) NORTH 89 DEGREES 50 MINUTES 37 SECONDS WEST, 292.26 FEET; 2.) SOUTH 54 DEGREES 34 MINUTES 28 SECONDS WEST, 403.02 FEET; 3.) SOUTH 26 DEGREES 45 MINUTES 31 SECONDS WEST, 155.36 FEET; 4.) NORTH 63 DEGREES 14 MINUTES 29 SECONDS WEST, 34.35 FEET; 5.) NORTHWESTERLY 49.38 FEET ON A CURVE TO THE RIGHT HAVING A RADIUS OF 270.00 FEET, THE CHORD OF SAID CURVE BEARS NORTH 58 DEGREES 00 MINUTES 09 SECONDS WEST, 49.31 FEET; 6.) SOUTH 37 DEGREES 14 MINUTES 11 SECONDS WEST, 175.39 FEET; 7.) SOUTH 57 DEGREES 43 MINUTES 20 SECONDS WEST, 121.84 FEET; THENCE NORTH 15 DEGREES 44 MINUTES 35 SECONDS WEST, 222.46 FEET; THENCE NORTH 23 DEGREES 57 MINUTES 54 SECONDS WEST, 208.81 FEET; THENCE SOUTHWESTERLY 37.49 FEET ON A CURVE TO THE RIGHT HAVING A RADIUS OF 1,030 FOOT, THE CHORD OF SAID CURVE BEARS SOUTH 64 DEGREES 47 MINUTES 33 SECONDS WEST, 37.49 FEET; THENCE NORTH 24 DEGREES 09 MINUTES 53 SECONDS WEST, 190.00 FEET; THENCE NORTH 70 DEGREES 54 MINUTES 34 SECONDS WEST, 58.96 FEET; THENCE NORTH 44 DEGREES 33 MINUTES 31 SECONDS EAST, 218.76 FEET; THENCE NORTH 58 DEGREES 12 MINUTES 15 SECONDS EAST, 68.57 FEET; THENCE NORTH 41 DEGREES 47 MINUTES 42 SECONDS EAST, 166.87 FEET; THENCE NORTH 76 DEGREES 17 MINUTES 37 SECONDS EAST, 125.88 FEET; THENCE NORTH 60 DEGREES 53 MINUTES 00 SECONDS EAST, 249.23 FEET; THENCE SOUTH 76 DEGREES 55 MINUTES 39 SECONDS EAST, 94.89 FEET; THENCE NORTH 57 DEGREES 14 MINUTES 18 SECONDS EAST, 175.91 FEET; THENCE NORTH 89 DEGREES 58 MINUTES 42 SECONDS EAST, 381.24 FEET TO THE POINT OF BEGINNING.

SAID TRACT CONTAINS 18.19 ACRES, MORE OR LESS.

SUBJECT TO EASEMENTS, CONDITIONS AND RESTRICTIONS OF RECORD.

THOUVENOT WADE & MOERCHEN, INC.

 □ CORPORATE OFFICE 4940 OLD COLLINSVILLE RD. SWANSEA, ILLINOIS 62226 TEL (618) 624-4488

☐ WATERLOO OFFICE 113 SOUTH MAIN STREET WATERLOO, ILLINOIS 62298 TEL (618) 939-5050

FAX (618) 624-6688

FAX (618) 939-3938 ☐ EDWARDSVILLE OFFICE

600 COUNTRY CLUB VIEW, SUITE EDWARDSVILLE, ILLINOIS 62025 TEL (618) 656-4040 FAX (618) 656-4343

ST. LOUIS OFFICE 720 OLIVE ST., SUITE 200A ST. LOUIS, MISSOURI 63101 TEL (314) 241-6300

FAX (314) 241-2391 ☐ ST. CHARLES OFFICE

400 N. 5TH STREET, SUITE 101 ST. CHARLES, MISSOURI 63301 TEL (636) 724-8300 FAX (636) 724-8304

ILLINOIS PROFESSIONAL DESIGN FIRM PROFESSIONAL ENGINEERING CORP. PROFESSIONAL STRUCTURAL ENGR. CORP.

62-035370 81-005202 ILLINOIS PROF. LAND SURVEYING CORP. 048-000029 MISSOURI PROFESSIONAL ENGR. CORP. NC 001528 MISSOURI LAND SURVEYING CORP. NC 000346

LICENSE NO.

184-001220

THIS PROFESSIONAL SERVICE CONFORMS TO THE CURRENT ILLINOIS MINIMUM STANDARDS FOR A BOUNDARY SURVEY.

Signature Date: _

engineering or survey project.

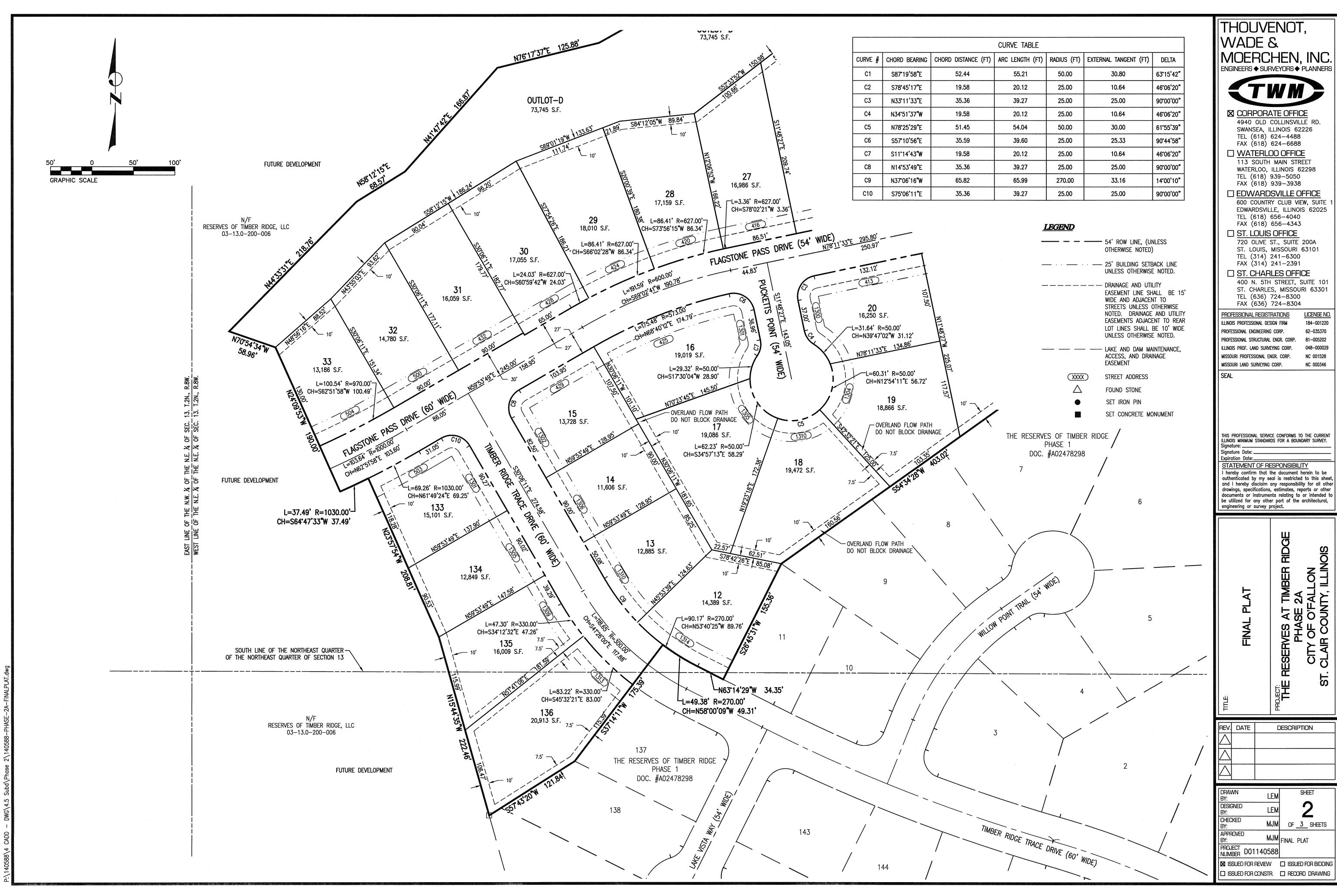
STATEMENT OF RESPONSIBILITY hereby confirm that the document herein to be authenticated by my seal is restricted to this sheet, and I hereby disclaim any responsibility for all other drawings, specifications, estimates, reports or other documents or instruments relating to or intended to be utilized for any other part of the architectural,

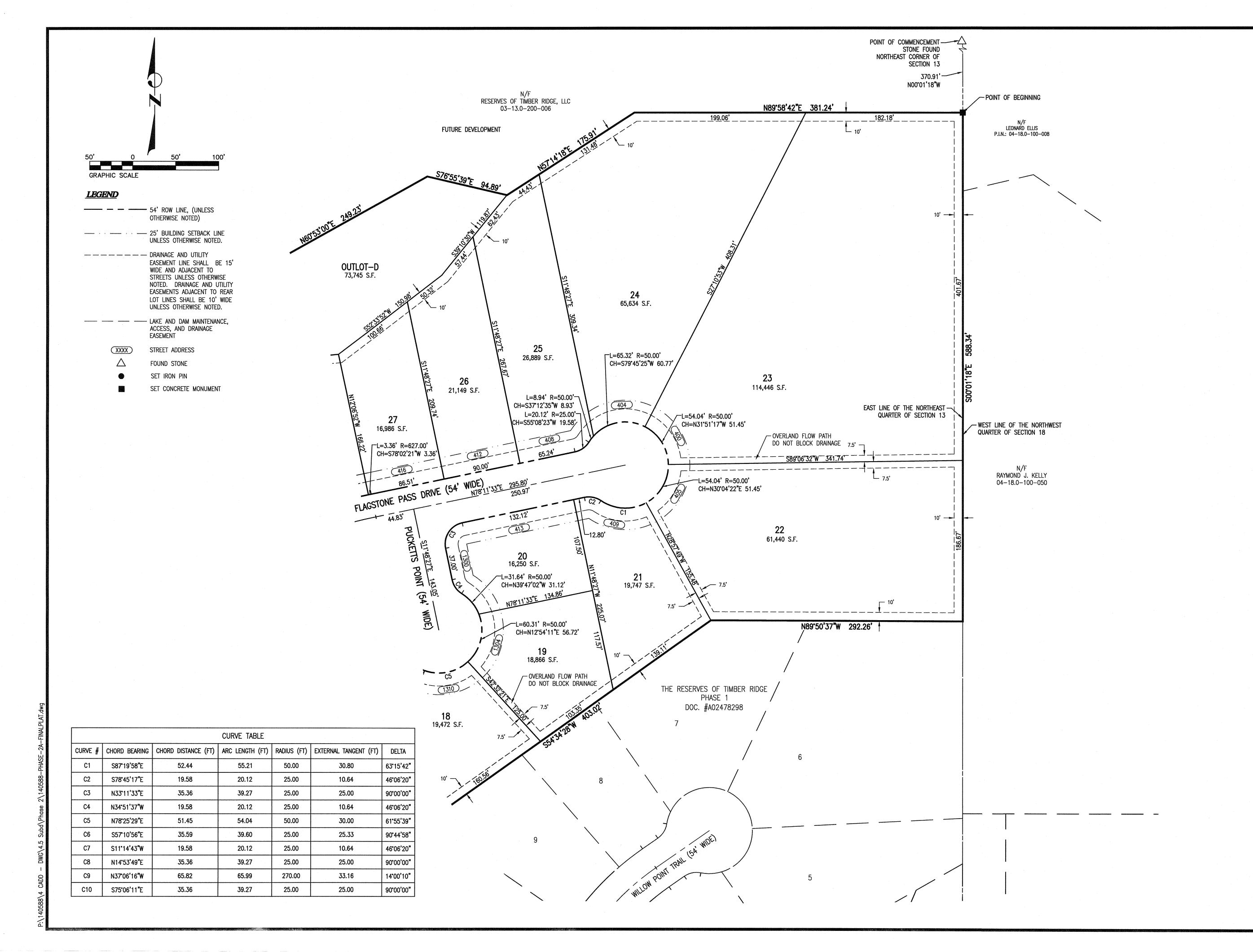
REV. DATE DESCRIPTION

DESIGNED CHECKED MJM OF 3 SHEETS APPROVED MJM FINAL PLAT NUMBER D01140588 ☑ ISSUED FOR REVIEW ☐ ISSUED FOR BIDDING

☐ ISSUED FOR CONSTR. ☐ RECORD DRAWING

DEPUTY





THOUVENOT,
WADE &
MOERCHEN, INC.
ENGINEERS & SURVEYORS & PLANNERS

(TWM)

CORPORATE OFFICE

4940 OLD COLLINSVILLE RD.

SWANSEA, ILLINOIS 62226

TEL (618) 624-4488

FAX (618) 624-6688

WATERLOO OFFICE

113 SOUTH MAIN STREET
WATERLOO, ILLINOIS 62298
TEL (618) 939-5050
FAX (618) 939-3938

EDWARDSVILLE OFFICE

600 COUNTRY CLUB VIEW, SUITE
EDWARDSVILLE, ILLINOIS 62025
TEL (618) 656-4040
FAX (618) 656-4343

TEL (314) 241-2391

ST. CHARLES OFFICE

400 N. 5TH STREET, SUITE 101

ST. CHARLES, MISSOURI 63301

TEL (636) 724-8300

FAX (636) 724-8304

PROFESSIONAL REGISTRATIONS
ILLINOIS PROFESSIONAL DESIGN FIRM
184-001220
PROFESSIONAL ENGINEERING CORP.
62-035370
PROFESSIONAL STRUCTURAL ENGR. CORP.
81-005202
ILLINOIS PROF. LAND SURVEYING CORP.
MISSOURI PROFESSIONAL ENGR. CORP.
MISSOURI LAND SURVEYING CORP.
NC 001528
MISSOURI LAND SURVEYING CORP.
NC 000346

SEAL

Expiration Date:___

STATEMENT OF RESPONSIBILITY

I hereby confirm that the document herein to be authenticated by my seal is restricted to this sheet, and I hereby disclaim any responsibility for all other drawings, specifications, estimates, reports or other documents or instruments relating to or intended to be utilized for any other part of the architectural, engineering or survey project.

FINAL PLAT

THE RESERVES AT TIMBE
PHASE 2A
CITY OF O'FALLO

DATE	DESCRIPTION	
-		
		DATE DESCRIPTION

•			
	DRAWN BY:	LEM	SHEET
	DESIGNED BY:	LEM	3
	CHECKED BY:	MJM	OF 3 SHEETS
	APPROVED BY:	MJM	FINAL PLAT
	PROJECT D	01140588	

☑ ISSUED FOR REVIEW ☐ ISSUED FOR BIDDING ☐ ISSUED FOR CONSTR. ☐ RECORD DRAWING



To: Mayor Graham and City Council

From: Ted Shekell, Community Development Director

Walter Denton, City Administrator

Date: April 4, 2016

Subject: Illini Trails 3rd Addition, Plat 1 Final Plat (1st Reading)

List of committees that have reviewed: At the March 28, 2016 Community Development Committee meeting, the committee reviewed the final plat. The committee discussed the final plat and recommended approval with a vote of 4-0.

Background

The applicant, Fulford Homes, is proposing Final Plat – Plat 1 of the 3rd Addition of Illini Trails, consisting of 18 single-family homes on 9.13 acres. This is Plat 1 of a larger, 24.88 acre development located at the southwest corner of the intersection of Lincoln Avenue and Kyle Road. The applicant is proposing to ultimately develop 57 single-family lots with lots ranging from 10,003 square feet to 20,865 square feet in size. A total of 4.00 acres of open space designated within four outlots, consisting of area on the perimeter of the development and detention areas within the development.

All streets within the subdivision consist of 54-foot right-of-way with 30 feet of pavement back of curb to back of curb. The subdivision will have access to Kyle Road, but not Lincoln Avenue to reduce curb cuts on a major north / south street. Lincoln Avenue is classified as a minor arterial street and entrances and exits should be limited according to the Comprehensive Plan. The proposed subdivision provides a connection to the existing Illini Trails subdivision. Sidewalks have been incorporated into the preliminary plat on both sides of the street.

Legal Considerations, if any: None

Budget Impact: There will be an annexation fee paid to the City of \$2,250 per lot and a fee of \$865 per lot will be paid to the City by the developer as a fee in lieu of park land.

Staff Recommendation: Community Development and Public Work staff recommends the Phase 2A Final Plat for approval, subject to final review of the improvements plans.

CITY OF O'FALLON, ILLINOIS	
ORDINANCE NO.	

AN ORDINANCE APPROVAL THE FINAL PLAT OF ILLINI TRAILS 3rd ADDITION PLAT 1

WHEREAS, the City of O'Fallon Community Development and Public Work Departments have reviewed and subsequently recommend the Final Plat and associated improvement plans for the Illini Trails 3rd Addition subdivision; and

WHEREAS, on March 28, 2016, the Community Development Committee of the City Council reviewed the final plat and recommended approval with a vote of 4-0; and

WHEREAS, the City Council has reviewed the Final Plat and finds it acceptable and to the public benefit.

NOW, THEREFORE, BE IT ORDAINED BY THE MAYOR AND CITY COUNCIL OF THE CITY OF O'FALLON, ST. CLAIR COUNTY, ILLINOIS AS FOLLOWS:

Section 1. That the final plat of Illini Trails $3^{\rm rd}$ Addition Plat 1 attached hereto as Exhibit A, be accepted and approved.

Section 2. That the City Clerk be and is hereby directed to file with the Recorder of Deeds of St. Clair County, Illinois, a copy of this Ordinance, along with a copy of the plat. The recording expense shall be borne by the person(s) requesting approval of the plat.

Upon its passage and approval, this Ordinance shall be in full force and effect ten (10) days after its publication in pamphlet form as required by law.

	Passed by the City Council this	day of	2016.					

ATTEST:	App	proved by the M	ne Mayor this					
(seal)	$of_{_}$		2016.					
Philip A. Goodwin,	City Clerk Gar	ry L. Graham, M	⁄Iayor					

ROLL	Roach	Bennett	Marsh	Smallheer	Holden	Cozad	Gerrish	SUB	SUM OF
CALL:								TOTALS	TOTALS
Aye									
Nay									
Absont									

Mouser

Hagarty

Drolet

SUB TOTALS

ROLL CALL:

Aye Nay Absent McCoskey

Meile

Kueker

Albrecht

S16-02: Illini Trails 3rd Addition - Plat 1

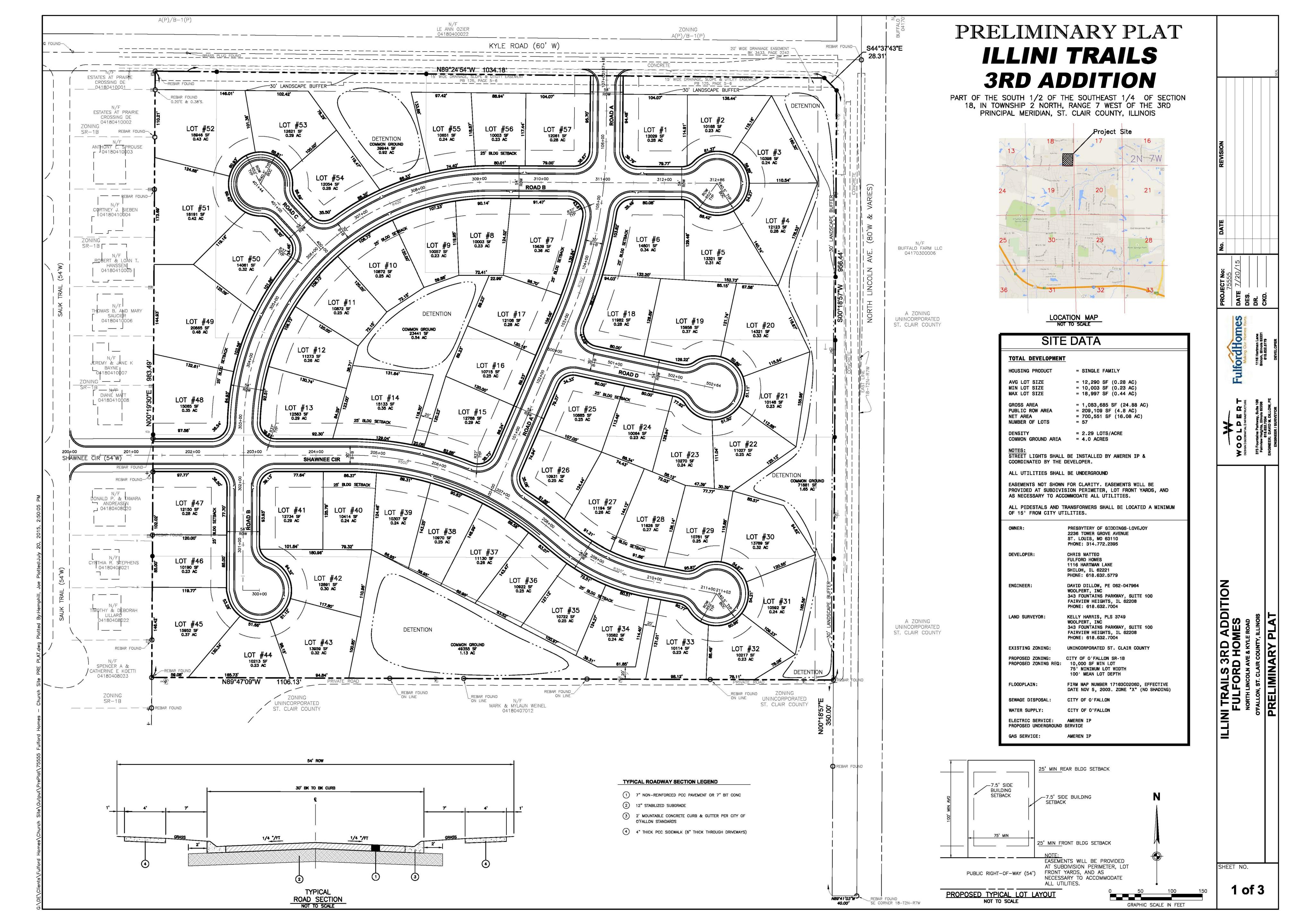


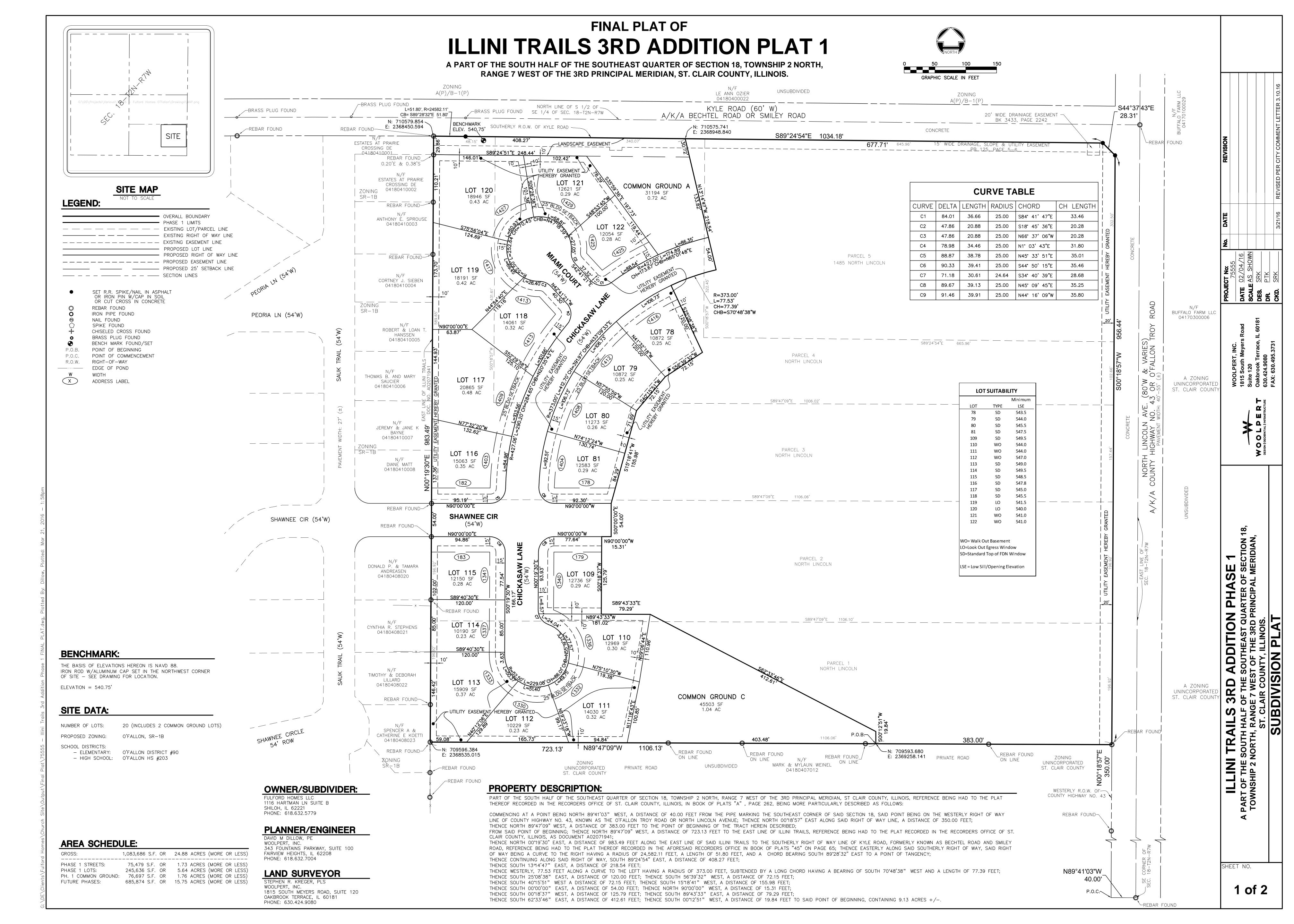


Subject Property 0 65 130 260 390 520 Feet









FINAL PLAT OF

ILLINI TRAILS 3RD ADDITION PHASE 1

A PART OF THE SOUTH HALF OF THE SOUTHEAST QUARTER OF SECTION 18, TOWNSHIP 2 NORTH, RANGE 7 WEST OF THE 3RD PRINCIPAL MERIDIAN, ST. CLAIR COUNTY, ILLINOIS.

EXISTING PARCEL INDEX	NUM
04-18.0-400-032 04-18.0-407-002 04-18.0-407-006 04-18.0-407-007 04-18.0-407-008	

<u>:R:</u>	THIS PLAT HAS BEEN SUBMITTED F RECORDING BY AND RETURN TO: NAME:	FOF
	ADDRESS:	

STATE OF ILLINOIS)) SS.)
	_ /
DESCRIBED IN THE ATT SURVEYED AND SUBDIV PURPOSES THEREIN SE	AT THE UNDERSIGNED IS THE OWNER OF THE LAND ACHED PLAT AND HAS CAUSED THE SAME TO BE IDED, AS INDICATED THEREON, FOR THE USES AND T FORTH, AND DOES HEREBY ACKNOWLEDGE AND ADOPT STYLE AND TITLE THEREON INDICTED.
ALSO, THIS IS TO CERT AND, TO THE BEST OF ENTIRELY WITHIN THE L	TIFY THAT THE PROPERTY BEING SUBDIVIDED AFORESAID OWNER'S KNOWLEDGE AND BELIEF, SAID SUBDIVISION LIES IMITS OF ELEMENTARY SCHOOL DISTRICT O'FALLON
	H SCHOOL DISTRICT O'FALLON HS #203. AY OF A.D., 20
FULFORD HOMES LLC	, , , , , , , , , , , , , , , , , , ,
BY: SIGNATURE	ATTEST:SIGNATURE
TITLE	TITLE
NOTARY CERT	
STATE OF ILLINOIS	\
COUNTY OF)) SS. _)
	, A NOTARY PUBLIC IN AND FOR SAID COUNTY, IN
THE STATE AFORESAID	DO HEREBY CERTIFY THAT
	, PERSONALLY KNOWN TO ME TO BE THE SAME
• •	ME(S) IS(ARE) SUBSCRIBED TO THE FOREGOING D BEFORE ME THIS DAY IN PERSON AND ACKNOWLEDGED
·	E ANNEXED PLAT AS THEIR(HIS/HER) OWN FREE AND
VOLUNTARY ACT(S), FC	OR THE USES AND PURPOSES THEREIN SET FORTH.
GIVEN UNDER MY HAND) AND NOTARIAL SEAL
THIS DAY OF	, 20
NOTARY PUBLIC	
NOTARY PUBLIC	
	NSENT CERTIFICATE
)
MORTGAGEE CO)) SS.
MORTGAGEE CO)) SS.
MORTGAGEE CO STATE OF ILLINOIS COUNTY OF)) SS. _)
MORTGAGEE CO STATE OF ILLINOIS COUNTY OF THE UNDERSIGNED, AS MORTGAGE DATED)) SS. —) MORTGAGEE, UNDER THE PROVISIONS OF A CERTAIN ————, A.D., 20—— AND RECORDED IN
MORTGAGEE CO STATE OF ILLINOIS COUNTY OF THE UNDERSIGNED, AS MORTGAGE DATED THE RECORDER OF DEE)) SS) MORTGAGEE, UNDER THE PROVISIONS OF A CERTAIN, A.D., 20 AND RECORDED IN DS OFFICE OF COUNTY, ILLINOIS
STATE OF ILLINOIS COUNTY OF THE UNDERSIGNED, AS MORTGAGE DATED THE RECORDER OF DEE ON THE)) SS. —) MORTGAGEE, UNDER THE PROVISIONS OF A CERTAIN ————, A.D., 20—— AND RECORDED IN
MORTGAGEE CO STATE OF ILLINOIS COUNTY OF THE UNDERSIGNED, AS MORTGAGE DATED THE RECORDER OF DEE ON THE AS DOCUMENT NO APPROVES THE ANNEXE) SS. MORTGAGEE, UNDER THE PROVISIONS OF A CERTAIN MORTGAGEE, UNDER THE PROVISIONS OF A CERTAIN A.D., 20 AND RECORDED IN DS OFFICE OF COUNTY, ILLINOIS DAY OF HEREBY CONSENTS TO AND D PLAT DEPICTED HEREON.
MORTGAGEE CO STATE OF ILLINOIS COUNTY OF THE UNDERSIGNED, AS MORTGAGE DATED THE RECORDER OF DEE ON THE AS DOCUMENT NO APPROVES THE ANNEXE)) SS. MORTGAGEE, UNDER THE PROVISIONS OF A CERTAIN, A.D., 20 AND RECORDED IN DS OFFICE OF COUNTY, ILLINOIS DAY OF HEREBY CONSENTS TO AND
MORTGAGEE CO STATE OF ILLINOIS COUNTY OF THE UNDERSIGNED, AS MORTGAGE DATED THE RECORDER OF DEE ON THE AS DOCUMENT NO APPROVES THE ANNEXE DATED THIS DAY) SS. MORTGAGEE, UNDER THE PROVISIONS OF A CERTAIN MORTGAGEE, UNDER THE PROVISIONS OF A CERTAIN A.D., 20 AND RECORDED IN DS OFFICE OF COUNTY, ILLINOIS DAY OF HEREBY CONSENTS TO AND D PLAT DEPICTED HEREON.
MORTGAGEE CO STATE OF ILLINOIS COUNTY OF THE UNDERSIGNED, AS MORTGAGE DATED THE RECORDER OF DEE ON THE AS DOCUMENT NO APPROVES THE ANNEXE DATED THIS DAY MORTGAGEE NAME:) SS) SS) MORTGAGEE, UNDER THE PROVISIONS OF A CERTAIN, A.D., 20 AND RECORDED IN DS OFFICE OF COUNTY, ILLINOIS DAY OF HEREBY CONSENTS TO AND ED PLAT DEPICTED HEREON. (**OF, A.D. 20
MORTGAGEE CO STATE OF ILLINOIS COUNTY OF THE UNDERSIGNED, AS MORTGAGE DATED THE RECORDER OF DEE ON THE AS DOCUMENT NO APPROVES THE ANNEXEDATED THIS DAY MORTGAGEE NAME: BY:)) SS) MORTGAGEE, UNDER THE PROVISIONS OF A CERTAIN, A.D., 20 AND RECORDED IN DS OFFICE OF COUNTY, ILLINOIS DAY OF A.D., 20 HEREBY CONSENTS TO AND D PLAT DEPICTED HEREON. (OF, A.D. 20 ATTEST:
MORTGAGEE CO STATE OF ILLINOIS COUNTY OF THE UNDERSIGNED, AS MORTGAGE DATED THE RECORDER OF DEE ON THE AS DOCUMENT NO APPROVES THE ANNEXEDATED THIS DAY MORTGAGEE NAME: BY:)) SS) MORTGAGEE, UNDER THE PROVISIONS OF A CERTAIN, A.D., 20 AND RECORDED IN DS OFFICE OF COUNTY, ILLINOIS DAY OF HEREBY CONSENTS TO AND DED PLAT DEPICTED HEREON. OF, A.D. 20
MORTGAGEE CO STATE OF ILLINOIS COUNTY OF THE UNDERSIGNED, AS MORTGAGE DATED THE RECORDER OF DEE ON THE AS DOCUMENT NO APPROVES THE ANNEXEDATED THIS DAY MORTGAGEE NAME: BY:)) SS) MORTGAGEE, UNDER THE PROVISIONS OF A CERTAIN, A.D., 20 AND RECORDED IN DS OFFICE OF COUNTY, ILLINOIS DAY OF A.D., 20 HEREBY CONSENTS TO AND D PLAT DEPICTED HEREON. (OF, A.D. 20 ATTEST:
MORTGAGEE CO STATE OF ILLINOIS COUNTY OF THE UNDERSIGNED, AS MORTGAGE DATED THE RECORDER OF DEE ON THE AS DOCUMENT NO APPROVES THE ANNEXED DATED THIS DAY MORTGAGEE NAME: BY: ITS:)) SS) MORTGAGEE, UNDER THE PROVISIONS OF A CERTAIN, A.D., 20 AND RECORDED IN IDS OFFICE OF COUNTY, ILLINOIS DAY OF HEREBY CONSENTS TO AND ED PLAT DEPICTED HEREON. (OF, A.D. 20 ATTEST: ITS: ITS:
MORTGAGEE CO STATE OF ILLINOIS COUNTY OF THE UNDERSIGNED, AS MORTGAGE DATED THE RECORDER OF DEE ON THE AS DOCUMENT NO APPROVES THE ANNEXED DATED THIS DAY MORTGAGEE NAME: BY: ITS:)) SS) MORTGAGEE, UNDER THE PROVISIONS OF A CERTAIN, A.D., 20 AND RECORDED IN DS OFFICE OF COUNTY, ILLINOIS DAY OF HEREBY CONSENTS TO AND ED PLAT DEPICTED HEREON. (OF, A.D. 20 ATTEST: ITS: ITS:
MORTGAGEE CO STATE OF ILLINOIS COUNTY OF THE UNDERSIGNED, AS MORTGAGE DATED THE RECORDER OF DEE ON THE AS DOCUMENT NO APPROVES THE ANNEXED DATED THIS DAY MORTGAGEE NAME: BY: ITS: NOTARY CERTINIOIS)) SS) MORTGAGEE, UNDER THE PROVISIONS OF A CERTAIN, A.D., 20 AND RECORDED IN DS OFFICE OF COUNTY, ILLINOIS DAY OF HEREBY CONSENTS TO AND DD PLAT DEPICTED HEREON. (OF, A.D. 20 ATTEST: ITS: ITS: IFICATE) SS.
MORTGAGEE CO STATE OF ILLINOIS COUNTY OF THE UNDERSIGNED, AS MORTGAGE DATED THE RECORDER OF DEE ON THE AS DOCUMENT NO APPROVES THE ANNEXE DATED THIS DAN MORTGAGEE NAME: BY: ITS: NOTARY CERTI STATE OF ILLINOIS COUNTY OF)) SS) MORTGAGEE, UNDER THE PROVISIONS OF A CERTAIN, A.D., 20 AND RECORDED IN DS OFFICE OF COUNTY, ILLINOIS DAY OF HEREBY CONSENTS TO AND DD PLAT DEPICTED HEREON. (OF, A.D. 20 ATTEST: ITS: ITS: IFICATE) SS.
MORTGAGEE CO STATE OF ILLINOIS COUNTY OF THE UNDERSIGNED, AS MORTGAGE DATED THE RECORDER OF DEE ON THE AS DOCUMENT NO APPROVES THE ANNEXED DATED THIS DAY MORTGAGEE NAME: BY: ITS: NOTARY CERTIONS COUNTY OF I,	MORTGAGEE, UNDER THE PROVISIONS OF A CERTAIN , A.D., 20 AND RECORDED IN IDS OFFICE OF, COUNTY, ILLINOIS DAY OF, A.D., 20 HEREBY CONSENTS TO AND ED PLAT DEPICTED HEREON. (OF, A.D. 20 ATTEST: ITS: ITS: IFICATE) SS, A NOTARY PUBLIC IN AND FOR SAID COUNTY, IN
MORTGAGEE CO STATE OF ILLINOIS COUNTY OF THE UNDERSIGNED, AS MORTGAGE DATED THE RECORDER OF DEE ON THE AS DOCUMENT NO APPROVES THE ANNEXED DATED THIS DAY MORTGAGEE NAME: BY: ITS: NOTARY CERTI STATE OF ILLINOIS COUNTY OF THE STATE AFORESAID,)) SS) MORTGAGEE, UNDER THE PROVISIONS OF A CERTAIN, A.D., 20 AND RECORDED IN DDS OFFICE OF COUNTY, ILLINOIS DAY OF HEREBY CONSENTS TO AND DD PLAT DEPICTED HEREON. (OF, A.D. 20 ATTEST: ITS: ITS: IFICATE) SS)
MORTGAGEE CO STATE OF ILLINOIS COUNTY OF THE UNDERSIGNED, AS MORTGAGE DATED THE RECORDER OF DEE ON THE AS DOCUMENT NO APPROVES THE ANNEXED DATED THIS DAN MORTGAGEE NAME: BY: ITS: NOTARY CERTIONS COUNTY OF THE STATE AFORESAID, AND THE STATE AFORESAID, AND)) SS) MORTGAGEE, UNDER THE PROVISIONS OF A CERTAIN, A.D., 20 AND RECORDED IN DS OFFICE OF, COUNTY, ILLINOIS DAY OF, A.D., 20 HEREBY CONSENTS TO AND ED PLAT DEPICTED HEREON. (OF, A.D. 20 ATTEST: ITS: ITS: DO HEREBY CERTIFY THAT
MORTGAGEE CO STATE OF ILLINOIS COUNTY OF THE UNDERSIGNED, AS MORTGAGE DATED THE RECORDER OF DEE ON THE AS DOCUMENT NO APPROVES THE ANNEXED DATED THIS DAY MORTGAGEE NAME: BY: ITS: THE STATE OF ILLINOIS COUNTY OF THE STATE AFORESAID, AND PERSON(S) WHOSE NAM CERTIFICATE, APPEARED)) SS) MORTGAGEE, UNDER THE PROVISIONS OF A CERTAIN, A.D., 20 AND RECORDED IN DS OFFICE OF COUNTY, ILLINOIS DAY OF, A.D., 20 HEREBY CONSENTS TO AND ED PLAT DEPICTED HEREON. (OF, A.D. 20 ATTEST: ITS: ITS: DO HEREBY CERTIFY THAT, PERSONALLY KNOWN TO ME TO BE THE SAME ME(S) IS(ARE) SUBSCRIBED TO THE FOREGOING DEFORE ME THIS DAY IN PERSON AND ACKNOWLEDGED
MORTGAGEE CO STATE OF ILLINOIS COUNTY OF THE UNDERSIGNED, AS MORTGAGE DATED THE RECORDER OF DEE ON THE AS DOCUMENT NO APPROVES THE ANNEXE DATED THIS DAY MORTGAGEE NAME: BY: ITS: THE: THE STATE OF ILLINOIS COUNTY OF THE STATE AFORESAID, AND PERSON(S) WHOSE NAM CERTIFICATE, APPEARED THE EXECUTION OF THE) SS. MORTGAGEE, UNDER THE PROVISIONS OF A CERTAIN MERCHANDIS OF AND ALLEY AND FOR AND ACKNOWLEDGED MORTGAGEE, UNDER THE PROVISIONS OF A CERTAIN MORTGAGE, UNDER THE PROVISIONS OF A CE
MORTGAGEE CO STATE OF ILLINOIS COUNTY OF THE UNDERSIGNED, AS MORTGAGE DATED THE RECORDER OF DEE ON THE AS DOCUMENT NO APPROVES THE ANNEXE DATED THIS DAY MORTGAGEE NAME: BY: ITS: THE: THE STATE OF ILLINOIS COUNTY OF THE STATE AFORESAID, AND PERSON(S) WHOSE NAM CERTIFICATE, APPEARED THE EXECUTION OF THE)) SS) MORTGAGEE, UNDER THE PROVISIONS OF A CERTAIN, A.D., 20 AND RECORDED IN DS OFFICE OF COUNTY, ILLINOIS DAY OF, A.D., 20 HEREBY CONSENTS TO AND ED PLAT DEPICTED HEREON. (OF, A.D. 20 ATTEST: ITS: ITS: DO HEREBY CERTIFY THAT, PERSONALLY KNOWN TO ME TO BE THE SAME ME(S) IS(ARE) SUBSCRIBED TO THE FOREGOING DEFORE ME THIS DAY IN PERSON AND ACKNOWLEDGED
MORTGAGEE CO STATE OF ILLINOIS COUNTY OF) SS) MORTGAGEE, UNDER THE PROVISIONS OF A CERTAIN
MORTGAGEE CO STATE OF ILLINOIS COUNTY OF THE UNDERSIGNED, AS MORTGAGE DATED THE RECORDER OF DEE ON THE AS DOCUMENT NO APPROVES THE ANNEXE DATED THIS DAY MORTGAGEE NAME: BY: ITS: THE: THE STATE OF ILLINOIS COUNTY OF THE STATE AFORESAID, AND PERSON(S) WHOSE NAM CERTIFICATE, APPEARED THE EXECUTION OF THE) SS) MORTGAGEE, UNDER THE PROVISIONS OF A CERTAIN
MORTGAGEE CO STATE OF ILLINOIS COUNTY OF THE UNDERSIGNED, AS MORTGAGE DATED THE RECORDER OF DEE ON THE AS DOCUMENT NO APPROVES THE ANNEXED DATED THIS DAN MORTGAGEE NAME: BY: ITS: NOTARY CERTINIS: STATE OF ILLINOIS COUNTY OF THE STATE AFORESAID, AND PERSON(S) WHOSE NAM CERTIFICATE, APPEARED THE EXECUTION OF THE VOLUNTARY ACT(S), FOR GIVEN UNDER MY HAND GIVEN UNDER MY) SS) MORTGAGEE, UNDER THE PROVISIONS OF A CERTAIN, A.D., 20 AND RECORDED IN DS OFFICE OF COUNTY, ILLINOIS HEREBY CONSENTS TO AND ED PLAT DEPICTED HEREON. (OF, A.D. 20 ATTEST: ITS: DO HEREBY CERTIFY THAT , PERSONALLY KNOWN TO ME TO BE THE SAME ME(S) IS(ARE) SUBSCRIBED TO THE FOREGOING DEFORE ME THIS DAY IN PERSON AND ACKNOWLEDGED E ANNEXED PLAT AS THEIR(HIS/HER) OWN FREE AND OR THE USES AND PURPOSES THEREIN SET FORTH.

NOTARY PUBLIC

STATE OF ILLINOIS STATE OF ILLINOIS SOUNTY OF ST. CLAIR STATE OF ILLINOIS SOUNTY OF ST. CLAIR STATE OF ILLINOIS SITHIS PLAT HAS BEEN REVIEWED FOR "911" IMPLEMENTATION THIS	COUNTY OF ST	LINOIS)) SS. . CLAIR)			
HEREBY CERTIFY THAT I FIND NO UNPAID OR FORFEITED TAXES OR SPECIAL SSSESSMENTS AGAINST ANY OF THE REAL ESTATE INCLUDED WITHIN THIS PLAT. DOUNTY CLERK DATE ONTE OTHER COORDINATOR CERTIFICATE STATE OF ILLINOIS SS. COUNTY OF ST. CLAIR SS. DITHS PLAT HAS BEEN REVIEWED FOR "911" IMPLEMENTATION THIS DAY OF, 2016. DITY COUNCIL CERTIFICATE STATE OF ILLINOIS SS. COUNTY OF ST. CLAIR SS. COUNTY OF ST. CLAIR SS. THE UNDERSIGNED, MAYOR OF THE CITY OF O'FALLON, ILLINOIS, DO HEREBY CERTIFY THAT THE PLAT SHOWN HEREIN WAS DULY PRESENTED TO THE CITY COUNCIL AND APPROVED AT A MEETING OF SAME HELD ON THE DAY OF THE UNDERSIGNED, MAYOR OF THE CITY OF O'FALLON, ILLINOIS, DO HEREBY CERTIFY THAT THE PLAT SHOWN HEREIN WAS DULY PRESENTED TO THE CITY COUNCIL AND APPROVED AT A MEETING OF SAME HELD ON THE DAY OF DITY CLERK MAYOR WAAPPING & PLATTING CERTIFICATE STATE OF ILLINOIS SS. COUNTY OF ST. CLAIR SS. APPROVED BY MAPPING AND PLATTING ON THIS DAY OF 2016. SIGNATURE DOWNER/ENGINEER'S CERTIFICATE STATE OF ILLINOIS SS. COUNTY OF ST. CLAIR SS. DOWNER/ENGINEER'S CERTIFICATE STATE OF ILLINOIS SS. COUNTY OF ST. CLAIR SS. APPROVED BY MAPPING AND PLATTING ON THIS DAY OF 2016. SIGNATURE DOWNER/ENGINEER'S CERTIFICATE STATE OF ILLINOIS SS. COUNTY OF ST. CLAIR SS. DOWNER/ENGINEER'S CERTIFICATE STATE OF ILLINOIS SS. COUNTY OF ST. CLAIR SS. DOWNER/ENGINEER'S CERTIFICATE STATE OF ILLINOIS SS. COUNTY OF ST. CLAIR SS. DOWNER/ENGINEER'S CERTIFICATE STATE OF ILLINOIS SS. COUNTY OF ST. CLAIR SS. DOWNER/ENGINEER'S CERTIFICATE STATE OF ILLINOIS SS. COUNTY OF ST. CLAIR SS. DOWNER/ENGINEER'S CERTIFICATE STATE OF ILLINOIS SS. COUNTY OF ST. CLAIR SS. DOWNER/ENGINEER'S CERTIFICATE STATE OF ILLINOIS SS. COUNTY OF ST. CLAIR SS. DOWNER/ENGINEER'S CERTIFICATE STATE OF ILLINOIS SS. COUNTY OF ST. CLAIR SS. DOWNER/ENGINEER'S CERTIFICATE STATE OF ILLINOIS SS. COUNTY OF ST. CLAIR SS. DOWNER/ENGINEER'S CERTIFICATE STATE OF ILLINOIS SS. COUNTY OF ST	I THE LINDERS	IONED COUNTY OF	EDIZ OE ST. OLAID		
DOUNTY CLERK DATE DIT COORDINATOR CERTIFICATE STATE OF ILLINOIS	HEREBY CERTIF	Y THAT I FIND NO	UNPAID OR FORE	FEITED TAXES OR	SPECIAL
STATE OF ILLINOIS SS. SOUNTY OF ST. CLAIR SS. SIHIS PLAT HAS BEEN REVIEWED FOR "911" IMPLEMENTATION THIS	COUNTY CLERK			DAT	 E
STATE OF ILLINOIS SS. SOUNTY OF ST. CLAIR SS. SIHIS PLAT HAS BEEN REVIEWED FOR "911" IMPLEMENTATION THIS					
STATE OF ILLINOIS SS. SOUNTY OF ST. CLAIR SS. SIHIS PLAT HAS BEEN REVIEWED FOR "911" IMPLEMENTATION THIS					
STATE OF ILLINOIS SS. SOUNTY OF ST. CLAIR SS. SIHIS PLAT HAS BEEN REVIEWED FOR "911" IMPLEMENTATION THIS	911 COORD	INATOR CER	TIFICATE		
THIS PLAT HAS BEEN REVIEWED FOR "911" IMPLEMENTATION THIS DAY OF, 2016. DAY OF ST. CLAIR COUNTY, ILLINOIS COUNTY OF ST. CLAIR) THE UNDERSIGNED, MAYOR OF THE CITY OF O'FALLON, ILLINOIS, DO HEREBY CERTIFY THAT THE PLAT SHOWN HEREIN WAS DULY PRESENTED TO THE DITY COUNCIL AND APPROVED AT A MEETING OF SAME HELD ON THE DAY OF, 2016. DAY OF, 2016. DAY OF ST. CLAIR) MAPPING & PLATTING CERTIFICATE STATE OF ILLINOIS) SS. COUNTY OF ST. CLAIR) APPROVED BY MAPPING AND PLATTING ON THIS DAY OF, 2016. SIGNATURE DAY OF, 2016. SIGNATURE DAY OF, 2016. DAY OF, 2016.		LINOIS)			
THIS DAY OF, 2016. BIT COORDINATOR ST CLAIR COUNTY, ILLINOIS STATE OF ILLINOIS	COUNTY OF ST	•			
CITY COUNCIL CERTIFICATE STATE OF ILLINOIS) SS. COUNTY OF ST. CLAIR) SS. COUNTY OF ST. CLAIR) SS. COUNTY OF ST. CLAIR) THE UNDERSIGNED, MAYOR OF THE CITY OF O'FALLON, ILLINOIS, DO HEREBY CERTIFY THAT THE PLAT SHOWN HEREIN WAS DULY PRESENTED TO THE CITY COUNCIL AND APPROVED AT A MEETING OF SAME HELD ON THE DAY OF 2016. CITY CLERK MAYOR MAPPING & PLATTING CERTIFICATE STATE OF ILLINOIS) SS. COUNTY OF ST. CLAIR) APPROVED BY MAPPING AND PLATTING ON THIS DAY OF, 2016. STATE OF ILLINOIS) SS. COUNTY OF ST. CLAIR) WE, THE UNDERSIGNED, OWNER AND ENGINEER, HEREBY WITNESS TO THE BEST OF OUR KNOWLEDGE AND BELIEF THAT THE DRAINAGE OF SURFACE WATERS WILL DE CONSTRUCTION OF THIS SUBDIVISION OR ANY PART THEREOF, OR THAT IF SUCH SURFACE WATER DRAINAGE WILL BE CHANGED, PROVISIONS WILL HAVE BEEN MADE FOR COLLECTION AND DIVERSION OF SUCH SURFACE WATERS INTO PUBLIC AREAS, OR DRAINS WHICH THE SUBDIVISION OF SUCH SURFACE WATERS INTO PUBLIC AREAS, OR DRAINS WHICH THE SUBDIVISION OF SUCH SURFACE WATERS INTO PUBLIC AREAS, OR DRAINS WHICH THE SUBDIVISION OF SUCH SURFACE WATERS INTO PUBLIC AREAS, OR DRAINS WHICH THE SUBDIVISION OF THE ADJOINING WILL BE PLANNED FOR IN ACCORDANCE WITH GENERALLY ACCEPTED ENGINEERING WILL SUCHOUSE HAS THE RIGHT TO USE, AND THAT SUCH SURFACE WATERS WILL BE PLANNED FOR IN ACCORDANCE WITH GENERALLY ACCEPTED ENGINEERING WILL SUCHOUSE THE LIKELHOOD OF DAMAGE TO THE ADJOINING	THIS PLAT HAS	BEEN REVIEWED	FOR "911" IMPLEN	MENTATION	
CITY COUNCIL CERTIFICATE STATE OF ILLINOIS) SS. COUNTY OF ST. CLAIR) THE UNDERSIGNED, MAYOR OF THE CITY OF O'FALLON, ILLINOIS, DO HEREBY CERTIFY THAT THE PLAT SHOWN HEREIN WAS DULY PRESENTED TO THE CITY COUNCIL AND APPROVED AT A MEETING OF SAME HELD ON THE DAY OF, 2016. CITY CLERK MAYOR MAPPING & PLATTING CERTIFICATE STATE OF ILLINOIS) SS. COUNTY OF ST. CLAIR) APPROVED BY MAPPING AND PLATTING ON THIS DAY OF, 2016. STATE OF ILLINOIS) SS. COUNTY OF ST. CLAIR) WE, THE UNDERSIGNED, OWNER AND ENGINEER, HEREBY WITNESS TO THE BEST OF UNITY OF ST. CLAIR) WE, THE UNDERSIGNED, OWNER AND ENGINEER, HEREBY WITNESS TO THE BEST OF UNITY OF ST. CLAIR) WE, THE UNDERSIGNED, OWNER AND ENGINEER, HEREBY WITNESS TO THE BEST OF UNITY OF ST. CLAIR) WE, THE UNDERSIGNED, OWNER AND ENGINEER, HEREBY WITNESS TO THE BEST OF UNITY OF ST. CLAIR) WE, THE UNDERSIGNED, OWNER AND ENGINEER, HEREBY WITNESS TO THE BEST OF THE CONSTRUCTION OF THIS SUBDIVISION OF ANY PART THEREOF, OR THAT IF SUCH SUBFACE WATERS WILL HAVE BEEN MADE FOR COLLECTION AND DIMERSION OF SUCH SURFACE WATERS INTO PUBLIC AREAS, OR DRAINS WHICH HE SUBDIVIDER HAS THE RICHIT TO USE, AND THAT SUCH SURFACE WATERS WILL HAVE BEEN MADE FOR COLLECTION AND DIMERSION OF SUCH SURFACE WATERS INTO PUBLIC AREAS, OR DRAINS WHICH HE SUBDIVIDER HAS THE RICHIT TO USE, AND THAT SUCH SURFACE WATERS WILL BE PLANNED FOR IN ACCORDANCE WITH GENERALLY ACCEPTED ENGINEERING PRACTICES SO AS TO REDUCE THE LIKELHHOOD OF DAMAGE TO THE ADDIVING	THIS	DAY OF	, 2010	6.	
CITY COUNCIL CERTIFICATE STATE OF ILLINOIS) SS. COUNTY OF ST. CLAIR) THE UNDERSIGNED, MAYOR OF THE CITY OF O'FALLON, ILLINOIS, DO HEREBY CERTIFY THAT THE PLAT SHOWN HEREIN WAS DULY PRESENTED TO THE CITY COUNCIL AND APPROVED AT A MEETING OF SAME HELD ON THE DAY OF, 2016. CITY CLERK MAYOR MAPPING & PLATTING CERTIFICATE STATE OF ILLINOIS) SS. COUNTY OF ST. CLAIR) APPROVED BY MAPPING AND PLATTING ON THIS DAY OF, 2016. STATE OF ILLINOIS) SS. COUNTY OF ST. CLAIR) WE, THE UNDERSIGNED, OWNER AND ENGINEER, HEREBY WITNESS TO THE BEST OF UNITY OF ST. CLAIR) WE, THE UNDERSIGNED, OWNER AND ENGINEER, HEREBY WITNESS TO THE BEST OF UNITY OF ST. CLAIR) WE, THE UNDERSIGNED, OWNER AND ENGINEER, HEREBY WITNESS TO THE BEST OF UNITY OF ST. CLAIR) WE, THE UNDERSIGNED, OWNER AND ENGINEER, HEREBY WITNESS TO THE BEST OF UNITY OF ST. CLAIR) WE, THE UNDERSIGNED, OWNER AND ENGINEER, HEREBY WITNESS TO THE BEST OF THE CONSTRUCTION OF THIS SUBDIVISION OF ANY PART THEREOF, OR THAT IF SUCH SUBFACE WATERS WILL HAVE BEEN MADE FOR COLLECTION AND DIMERSION OF SUCH SURFACE WATERS INTO PUBLIC AREAS, OR DRAINS WHICH HE SUBDIVIDER HAS THE RICHIT TO USE, AND THAT SUCH SURFACE WATERS WILL HAVE BEEN MADE FOR COLLECTION AND DIMERSION OF SUCH SURFACE WATERS INTO PUBLIC AREAS, OR DRAINS WHICH HE SUBDIVIDER HAS THE RICHIT TO USE, AND THAT SUCH SURFACE WATERS WILL BE PLANNED FOR IN ACCORDANCE WITH GENERALLY ACCEPTED ENGINEERING PRACTICES SO AS TO REDUCE THE LIKELHHOOD OF DAMAGE TO THE ADDIVING					
STATE OF ILLINOIS)) SS. COUNTY OF ST. CLAIR) THE UNDERSIGNED, MAYOR OF THE CITY OF O'FALLON, ILLINOIS, DO HEREBY CERTIFY THAT THE PLAT SHOWN HEREIN WAS DULY PRESENTED TO THE CITY COUNCIL AND APPROVED AT A MEETING OF SAME HELD ON THE DAY OF, 2016. CITY CLERK MAYOR MAPPING & PLATTING CERTIFICATE STATE OF ILLINOIS)) SS. COUNTY OF ST. CLAIR) APPROVED BY MAPPING AND PLATTING ON THIS DAY OF, 2016. SIGNATURE DWNER/ENGINEER'S CERTIFICATE STATE OF ILLINOIS) SS. COUNTY OF ST. CLAIR) WE, THE UNDERSIGNED, OWNER AND ENGINEER, HEREBY WITNESS TO THE BEST OF OUR KNOWLEDGE AND BELIEF THAT THE DRAINAGE OF SURFACE WATERS WILL NOT BE CHANGED BY THE CONSTRUCTION OF THIS SUBDIVISION OR ANY PART THEREOF, OR THAT IF SUCH SURFACE WATER DRAINAGE WILL BE CHANGED BY THE CONSTRUCTION OF THIS SUBDIVISION OR ANY PART THEREOF, OR THAT IF SUCH SURFACE WATER DRAINAGE WILL BE CHANGED BY THE CONSTRUCTION OF THIS SUBDIVISION OR ANY PART THEREOF, OR THAT IF SUCH SURFACE WATER DRAINAGE WILL BE CHANGED BY THE CONSTRUCTION OF THIS SUBDIVISION OR ANY PART THEREOF, OR THAT IF SUCH SURFACE WATERS INTO PUBLIC AREAS, OR DRAINS WHICH HE SUBDIVIDER HAS THE RIGHT TO USE, AND THAT SUCH SURFACE WATERS WILL BE CHANGED THE RIGHT TO USE, AND THAT SUCH SURFACE WATERS WILL BE CHANGED THE RIGHT TO USE, AND THAT SUCH SURFACE WATERS WILL BE CHANGED THE RIGHT TO USE, AND THAT SUCH SURFACE WATERS WILL BE CHANGED THE RIGHT TO USE, AND THAT SUCH SURFACE WATERS WILL BE CHANGED TO THE ADJOINING OF DAMAGE TO THE ADJOINING OF CONTROL OF THE SUBDIVIDER OF THE RIGHT TO USE, AND THAT SUCH SURFACE WATERS WILL BE CHANGED OF DAMAGE OF THE ADJOINING OF THE					
STATE OF ILLINOIS)) SS. COUNTY OF ST. CLAIR) THE UNDERSIGNED, MAYOR OF THE CITY OF O'FALLON, ILLINOIS, DO HEREBY CERTIFY THAT THE PLAT SHOWN HEREIN WAS DULY PRESENTED TO THE CITY COUNCIL AND APPROVED AT A MEETING OF SAME HELD ON THE DAY OF, 2016. CITY CLERK MAYOR MAPPING & PLATTING CERTIFICATE STATE OF ILLINOIS)) SS. COUNTY OF ST. CLAIR) APPROVED BY MAPPING AND PLATTING ON THIS DAY OF, 2016. SIGNATURE DWNER/ENGINEER'S CERTIFICATE STATE OF ILLINOIS) SS. COUNTY OF ST. CLAIR) WE, THE UNDERSIGNED, OWNER AND ENGINEER, HEREBY WITNESS TO THE BEST OF OUR KNOWLEDGE AND BELIEF THAT THE DRAINAGE OF SURFACE WATERS WILL NOT BE CHANGED BY THE CONSTRUCTION OF THIS SUBDIVISION OR ANY PART THEREOF, OR THAT IF SUCH SURFACE WATER DRAINAGE WILL BE CHANGED BY THE CONSTRUCTION OF THIS SUBDIVISION OR ANY PART THEREOF, OR THAT IF SUCH SURFACE WATER DRAINAGE WILL BE CHANGED BY THE CONSTRUCTION OF THIS SUBDIVISION OR ANY PART THEREOF, OR THAT IF SUCH SURFACE WATER DRAINAGE WILL BE CHANGED BY THE CONSTRUCTION OF THIS SUBDIVISION OR ANY PART THEREOF, OR THAT IF SUCH SURFACE WATERS INTO PUBLIC AREAS, OR DRAINS WHICH HE SUBDIVIDER HAS THE RIGHT TO USE, AND THAT SUCH SURFACE WATERS WILL BE CHANGED THE RIGHT TO USE, AND THAT SUCH SURFACE WATERS WILL BE CHANGED THE RIGHT TO USE, AND THAT SUCH SURFACE WATERS WILL BE CHANGED THE RIGHT TO USE, AND THAT SUCH SURFACE WATERS WILL BE CHANGED THE RIGHT TO USE, AND THAT SUCH SURFACE WATERS WILL BE CHANGED TO THE ADJOINING OF DAMAGE TO THE ADJOINING OF CONTROL OF THE SUBDIVIDER OF THE RIGHT TO USE, AND THAT SUCH SURFACE WATERS WILL BE CHANGED OF DAMAGE OF THE ADJOINING OF THE					
STATE OF ILLINOIS)) SS. COUNTY OF ST. CLAIR) THE UNDERSIGNED, MAYOR OF THE CITY OF O'FALLON, ILLINOIS, DO HEREBY CERTIFY THAT THE PLAT SHOWN HEREIN WAS DULY PRESENTED TO THE CITY COUNCIL AND APPROVED AT A MEETING OF SAME HELD ON THE DAY OF, 2016. CITY CLERK MAYOR MAPPING & PLATTING CERTIFICATE STATE OF ILLINOIS)) SS. COUNTY OF ST. CLAIR) APPROVED BY MAPPING AND PLATTING ON THIS DAY OF, 2016. SIGNATURE DWNER/ENGINEER'S CERTIFICATE STATE OF ILLINOIS) SS. COUNTY OF ST. CLAIR) WE, THE UNDERSIGNED, OWNER AND ENGINEER, HEREBY WITNESS TO THE BEST OF OUR KNOWLEDGE AND BELIEF THAT THE DRAINAGE OF SURFACE WATERS WILL NOT BE CHANGED BY THE CONSTRUCTION OF THIS SUBDIVISION OR ANY PART THEREOF, OR THAT IF SUCH SURFACE WATER DRAINAGE WILL BE CHANGED BY THE CONSTRUCTION OF THIS SUBDIVISION OR ANY PART THEREOF, OR THAT IF SUCH SURFACE WATER DRAINAGE WILL BE CHANGED BY THE CONSTRUCTION OF THIS SUBDIVISION OR ANY PART THEREOF, OR THAT IF SUCH SURFACE WATER DRAINAGE WILL BE CHANGED BY THE CONSTRUCTION OF THIS SUBDIVISION OR ANY PART THEREOF, OR THAT IF SUCH SURFACE WATERS INTO PUBLIC AREAS, OR DRAINS WHICH HE SUBDIVIDER HAS THE RIGHT TO USE, AND THAT SUCH SURFACE WATERS WILL BE CHANGED THE RIGHT TO USE, AND THAT SUCH SURFACE WATERS WILL BE CHANGED THE RIGHT TO USE, AND THAT SUCH SURFACE WATERS WILL BE CHANGED THE RIGHT TO USE, AND THAT SUCH SURFACE WATERS WILL BE CHANGED THE RIGHT TO USE, AND THAT SUCH SURFACE WATERS WILL BE CHANGED TO THE ADJOINING OF DAMAGE TO THE ADJOINING OF CONTROL OF THE SUBDIVIDER OF THE RIGHT TO USE, AND THAT SUCH SURFACE WATERS WILL BE CHANGED OF DAMAGE OF THE ADJOINING OF THE					
STATE OF ILLINOIS)) SS. COUNTY OF ST. CLAIR) THE UNDERSIGNED, MAYOR OF THE CITY OF O'FALLON, ILLINOIS, DO HEREBY CERTIFY THAT THE PLAT SHOWN HEREIN WAS DULY PRESENTED TO THE CITY COUNCIL AND APPROVED AT A MEETING OF SAME HELD ON THE DAY OF, 2016. CITY CLERK MAYOR MAPPING & PLATTING CERTIFICATE STATE OF ILLINOIS)) SS. COUNTY OF ST. CLAIR) APPROVED BY MAPPING AND PLATTING ON THIS DAY OF, 2016. SIGNATURE DWNER/ENGINEER'S CERTIFICATE STATE OF ILLINOIS) SS. COUNTY OF ST. CLAIR) WE, THE UNDERSIGNED, OWNER AND ENGINEER, HEREBY WITNESS TO THE BEST OF OUR KNOWLEDGE AND BELIEF THAT THE DRAINAGE OF SURFACE WATERS WILL NOT BE CHANGED BY THE CONSTRUCTION OF THIS SUBDIVISION OR ANY PART THEREOF, OR THAT IF SUCH SURFACE WATER DRAINAGE WILL BE CHANGED BY THE CONSTRUCTION OF THIS SUBDIVISION OR ANY PART THEREOF, OR THAT IF SUCH SURFACE WATER DRAINAGE WILL BE CHANGED BY THE CONSTRUCTION OF THIS SUBDIVISION OR ANY PART THEREOF, OR THAT IF SUCH SURFACE WATER DRAINAGE WILL BE CHANGED BY THE CONSTRUCTION OF THIS SUBDIVISION OR ANY PART THEREOF, OR THAT IF SUCH SURFACE WATERS INTO PUBLIC AREAS, OR DRAINS WHICH HE SUBDIVIDER HAS THE RIGHT TO USE, AND THAT SUCH SURFACE WATERS WILL BE CHANGED THE RIGHT TO USE, AND THAT SUCH SURFACE WATERS WILL BE CHANGED THE RIGHT TO USE, AND THAT SUCH SURFACE WATERS WILL BE CHANGED THE RIGHT TO USE, AND THAT SUCH SURFACE WATERS WILL BE CHANGED THE RIGHT TO USE, AND THAT SUCH SURFACE WATERS WILL BE CHANGED TO THE ADJOINING OF DAMAGE TO THE ADJOINING OF CONTROL OF THE SUBDIVIDER OF THE RIGHT TO USE, AND THAT SUCH SURFACE WATERS WILL BE CHANGED OF DAMAGE OF THE ADJOINING OF THE					
SS. COUNTY OF ST. CLAIR SS. THE UNDERSIGNED, MAYOR OF THE CITY OF O'FALLON, ILLINOIS, DO HEREBY CERTIFY THAT THE PLAT SHOWN HEREIN WAS DULY PRESENTED TO THE CITY COUNCIL AND APPROVED AT A MEETING OF SAME HELD ON THE DAY OF, 2016. CITY CLERK MAYOR MAPPING & PLATTING CERTIFICATE STATE OF ILLINOIS SS. COUNTY OF ST. CLAIR APPROVED BY MAPPING AND PLATTING ON THIS DAY OF, 2016. STATE OF ILLINOIS SIGNATURE STATE OF ILLINOIS SIGNATURE STATE OF ILLINOIS SIGNATURE SIGNATURE DWNER/ENGINEER'S CERTIFICATE STATE OF ILLINOIS SIGNATURE STATE OF ILLINOIS SIGNATURE DYNOIS STATE OF THE CONSTRUCTION OF THIS SUBDIVISION OR ANY PART THEREOF, OR THAT IF SUCH SURFACE WATER DRAINAGE OF SURFACE WATERS WILL NOT BE CHANGED BY THE CONSTRUCTION OF THIS SUBDIVISION OR ANY PART THEREOF, OR THAT IF SUCH SURFACE WATER DRAINAGE WILL BE CHANGED, CANDAIS WHICH HIER SUBDIVISION SWILL HAVE BEEN MADE FOR COLLECTION AND DIVERSION OF SUCH SURFACE WATERS HILL HAVE BEEN MADE FOR COLLECTION AND DIVERSION OF SUCH SURFACE WATERS HILL HAVE BEEN MADE FOR COLLECTION AND DIVERSION OF SUCH SURFACE WATERS INTO PUBLIC AREAS, OR DRAINS WHICH HIS SUBDIVIDER HAS THE RIGHT TO USE, AND THAT SUCH SURFACE WATERS WILL BE PLANNED FOR IN ACCORDANCE WITH GENERALLY ACCEPTED ENGINEERING PRACTICES SO AS TO REDUCE THE LIKELIHOOD OF DAMAGE TO THE ADJOINING			CAIE		
THE UNDERSIGNED, MAYOR OF THE CITY OF O'FALLON, ILLINOIS, DO HEREBY CERTIFY THAT THE PLAT SHOWN HEREIN WAS DULY PRESENTED TO THE CITY COUNCIL AND APPROVED AT A MEETING OF SAME HELD ON THE DAY OF, 2016. MAPPING & PLATTING CERTIFICATE STATE OF ILLINOIS) SS. COUNTY OF ST. CLAIR) APPROVED BY MAPPING AND PLATTING ON THIS DAY OF, 2016. STATE OF ILLINOIS) SS. COUNTY OF ST. CLAIR) OWNER/ENGINEER'S CERTIFICATE STATE OF ILLINOIS) SS. COUNTY OF ST. CLAIR) WE, THE UNDERSIGNED, OWNER AND ENGINEER, HEREBY WITNESS TO THE BEST OF OUR KNOWLEDGE AND BELIEF THAT THE DRAINAGE OF SURFACE WATERS WILL NOT BE CHANGED BY THE CONSTRUCTION OF THIS SUBDIVISION OR ANY PART THEREOF, OR THAT IF SUCH SURFACE WATER DRAINAGE WILL BE CHANGED, REASONABLE PROVISIONS WILL HAVE BEEN MADE FOR COLLECTION AND DIVERSION OF SUCH SURFACE WATERS WILL HAVE BEEN MADE FOR COLLECTION AND DIVERSION OF SUCH SURFACE WATERS HICH HE SUBDIVIDER HAS THE RIGHT TO USE, AND THAT SUCH SURFACE WATERS WILL BE PLANNED FOR IN ACCORDANCE WITH GENERALLY ACCEPTED ENGINEERING PRACTICESS OAS TO REDUCE THE LIKELIHOOD OF DAMAGE TO THE ADJOINING) SS.			
DETTIFY THAT THE PLAT SHOWN HEREIN WAS DULY PRESENTED TO THE CITY COUNCIL AND APPROVED AT A MEETING OF SAME HELD ON THE DAY OF, 2016. MAPPING & PLATTING CERTIFICATE STATE OF ILLINOIS) SS. COUNTY OF ST. CLAIR) APPROVED BY MAPPING AND PLATTING ON THIS DAY OF, 2016. SIGNATURE STATE OF ILLINOIS) SS. COUNTY OF ST. CLAIR) WE, THE UNDERSIGNED, OWNER AND ENGINEER, HEREBY WITNESS TO THE BEST OF OUR KNOWLEDGE AND BELIEF THAT THE DRAINAGE OF SURFACE WATERS WILL NOT BE CHANGED BY THE CONSTRUCTION OF THIS SUBDIVISION OR ANY PART THEREOF, OR THAT IF SUCH SURFACE WATERS DRAINAGE WILL BE CHANGED, REASONABLE PROVISIONS WILL HAVE BEEN MADE FOR COLLECTION AND DIVERSION OF SUCH SURFACE WATERS INTO PUBBLIC AREAS, OR DRAINS WHICH THE SUBDIVIDER HAS THE RIGHT TO USE, AND THAT SUCH SURFACE WATERS WILL BE PLANNED FOR IN ACCORDANCE WITH ECREPALLY ACCEPTED ENGINEERING PRACACTERS ON AS TO REDUCE THE LIKELHOOD OF DAMAGE TO THE ADJOINING WILL BE PLANNED FOR IN ACCORDANCE WITH GENERALLY ACCEPTED ENGINEERING PRACACTICES SO AS TO REDUCE THE LIKELHOOD OF DAMAGE TO THE ADJOINING	COUNTY OF ST	. CLAIR)			
MAPPING & PLATTING CERTIFICATE STATE OF ILLINOIS) SS. COUNTY OF ST. CLAIR) APPROVED BY MAPPING AND PLATTING ON THIS DAY OF, 2016. SIGNATURE STATE OF ILLINOIS) SS. COUNTY OF ST. CLAIR) WE, THE UNDERSIGNED, OWNER AND ENGINEER, HEREBY WITNESS TO THE BEST OF OUR KNOWLEDGE AND BELIEF THAT THE DRAINAGE OF SURFACE WATERS WILL NOT BE CHANGED BY THE CONSTRUCTION OF THIS SUBDIVISION OR ANY PART THEREOF, OR THAT IF SUCH SURFACE WATER STATE DRAINAGE WILL BE CHANGED, REASONABLE PROVISIONS WILL HAVE BEEN MADE FOR COLLECTION AND DIVERSION OF SUCH SURFACE WATERS INTO PUBLIC AREAS, OR DRAINS WHICH THE SUBDIVIDER HAS THE RIGHT TO USE, AND THAT SUCH SURFACE WATERS WILL BE PLANNED FOR IN ACCORDANCE WITH GENERALLY ACCEPTED ENGINEERING PRACTICES SO AS TO REDUCE THE LIKELIHOOD OF DAMAGE TO THE ADJOINING PRACTICES SO AS TO REDUCE THE LIKELIHOOD OF DAMAGE TO THE ADJOINING	CERTIFY THAT	THE PLAT SHOWN	HEREIN WAS DULY	PRESENTED TO	THE CITY
MAPPING & PLATTING CERTIFICATE STATE OF ILLINOIS) SS. COUNTY OF ST. CLAIR) APPROVED BY MAPPING AND PLATTING ON THIS DAY OF, 2016. SIGNATURE DWNER/ENGINEER'S CERTIFICATE STATE OF ILLINOIS) SS. COUNTY OF ST. CLAIR) WE, THE UNDERSIGNED, OWNER AND ENGINEER, HEREBY WITNESS TO THE BEST OF OUR KNOWLEDGE AND BELIEF THAT THE DRAINAGE OF SURFACE WATERS WILL NOT BE CHANGED BY THE CONSTRUCTION OF THIS SUBDIVISION OR ANY PART THEREOF, OR THAT IF SUCH SURFACE WATER DRAINAGE WILL BE CHANGED, REASONABLE PROVISIONS WILL HAVE BEEN MADE FOR COLLECTION AND DIMERSION OF SUCH SURFACE WATERS INTO PUBLIC AREAS, OR DRAINS WHICH THE SUBDIVIDER HAS THE RIGHT TO USE, AND THAT SUCH SURFACE WATERS WILL BE PLANNED FOR IN ACCORDANCE WITH GENERALLY ACCEPTED ENGINEERING PRACTICES SO AS TO REDUCE THE LIKELIHOOD OF DAMAGE TO THE ADJOINING			EETING OF SAME	HELD ON THE	DAY OF
MAPPING & PLATTING CERTIFICATE STATE OF ILLINOIS) SS. COUNTY OF ST. CLAIR) APPROVED BY MAPPING AND PLATTING ON THIS DAY OF, 2016. SIGNATURE DWNER/ENGINEER'S CERTIFICATE STATE OF ILLINOIS) SS. COUNTY OF ST. CLAIR) WE, THE UNDERSIGNED, OWNER AND ENGINEER, HEREBY WITNESS TO THE BEST OF OUR KNOWLEDGE AND BELIEF THAT THE DRAINAGE OF SURFACE WATERS WILL NOT BE CHANGED BY THE CONSTRUCTION OF THIS SUBDIVISION OR ANY PART THEREOF, OR THAT IF SUCH SURFACE WATER DRAINAGE WILL BE CHANGED, REASONABLE PROVISIONS WILL HAVE BEEN MADE FOR COLLECTION AND DIMERSION OF SUCH SURFACE WATERS INTO PUBLIC AREAS, OR DRAINS WHICH THE SUBDIVIDER HAS THE RIGHT TO USE, AND THAT SUCH SURFACE WATERS WILL BE PLANNED FOR IN ACCORDANCE WITH GENERALLY ACCEPTED ENGINEERING PRACTICES SO AS TO REDUCE THE LIKELIHOOD OF DAMAGE TO THE ADJOINING					
STATE OF ILLINOIS) SS. COUNTY OF ST. CLAIR) APPROVED BY MAPPING AND PLATTING ON THIS DAY OF, 2016. SIGNATURE SIGNATURE STATE OF ILLINOIS) SS. COUNTY OF ST. CLAIR) WE, THE UNDERSIGNED, OWNER AND ENGINEER, HEREBY WITNESS TO THE BEST OF OUR KNOWLEDGE AND BELIEF THAT THE DRAINAGE OF SURFACE WATERS WILL NOT BE CHANGED BY THE CONSTRUCTION OF THIS SUBDIVISION OR ANY PART THEREOF, OR THAT IF SUCH SURFACE WATER DRAINAGE WILL BE CHANGED, REASONABLE PROVISIONS WILL HAVE BEEN MADE FOR COLLECTION AND DIVERSION OF SUCH SURFACE WATERS INTO PUBLIC AREAS, OR DRAINS WHICH THE SUBDIVIDER HAS THE RIGHT TO USE, AND THAT SUCH SURFACE WATERS PRACTICES SO AS TO REDUCE THE LIKELIHOOD OF DAMAGE TO THE ADJOINING PRACTICES SO AS TO REDUCE THE LIKELIHOOD OF DAMAGE TO THE ADJOINING					
STATE OF ILLINOIS) SS. COUNTY OF ST. CLAIR) APPROVED BY MAPPING AND PLATTING ON THIS DAY OF, 2016. SIGNATURE SIGNATURE STATE OF ILLINOIS) SS. COUNTY OF ST. CLAIR) WE, THE UNDERSIGNED, OWNER AND ENGINEER, HEREBY WITNESS TO THE BEST OF OUR KNOWLEDGE AND BELIEF THAT THE DRAINAGE OF SURFACE WATERS WILL NOT BE CHANGED BY THE CONSTRUCTION OF THIS SUBDIVISION OR ANY PART THEREOF, OR THAT IF SUCH SURFACE WATER DRAINAGE WILL BE CHANGED, REASONABLE PROVISIONS WILL HAVE BEEN MADE FOR COLLECTION AND DIVERSION OF SUCH SURFACE WATERS INTO PUBLIC AREAS, OR DRAINS WHICH THE SUBDIVIDER HAS THE RIGHT TO USE, AND THAT SUCH SURFACE WATERS PRACTICES SO AS TO REDUCE THE LIKELIHOOD OF DAMAGE TO THE ADJOINING PRACTICES SO AS TO REDUCE THE LIKELIHOOD OF DAMAGE TO THE ADJOINING	 CITY CLERK		 MAYOR		
STATE OF ILLINOIS) SS. COUNTY OF ST. CLAIR) APPROVED BY MAPPING AND PLATTING ON THIS DAY OF, 2016. SIGNATURE SIGNATURE STATE OF ILLINOIS) SS. COUNTY OF ST. CLAIR) WE, THE UNDERSIGNED, OWNER AND ENGINEER, HEREBY WITNESS TO THE BEST OF OUR KNOWLEDGE AND BELIEF THAT THE DRAINAGE OF SURFACE WATERS WILL NOT BE CHANGED BY THE CONSTRUCTION OF THIS SUBDIVISION OR ANY PART THEREOF, OR THAT IF SUCH SURFACE WATER DRAINAGE WILL BE CHANGED, REASONABLE PROVISIONS WILL HAVE BEEN MADE FOR COLLECTION AND DIVERSION OF SUCH SURFACE WATERS INTO PUBLIC AREAS, OR DRAINS WHICH THE SUBDIVIDER HAS THE RIGHT TO USE, AND THAT SUCH SURFACE WATERS PRACTICES SO AS TO REDUCE THE LIKELIHOOD OF DAMAGE TO THE ADJOINING PRACTICES SO AS TO REDUCE THE LIKELIHOOD OF DAMAGE TO THE ADJOINING	CITY CLERK		 MAYOR		
) SS. COUNTY OF ST. CLAIR) APPROVED BY MAPPING AND PLATTING ON THIS DAY OF, 2016. SIGNATURE SIGNATURE STATE OF ILLINOIS)					
APPROVED BY MAPPING AND PLATTING ON THIS DAY OF, 2016. **SIGNATURE** **SIGNATURE	MAPPING 8				
SIGNATURE SIGNATURE STATE OF ILLINOIS)	MAPPING &	LINOIS)) SS.			
OWNER/ENGINEER'S CERTIFICATE STATE OF ILLINOIS)	MAPPING &	LINOIS)) SS.			
OWNER/ENGINEER'S CERTIFICATE STATE OF ILLINOIS)	MAPPING 8 STATE OF ILI COUNTY OF ST	LINOIS)) SS. CLAIR)	ERTIFICATE	DAY OF	, 2016.
STATE OF ILLINOIS) SS. COUNTY OF ST. CLAIR) WE, THE UNDERSIGNED, OWNER AND ENGINEER, HEREBY WITNESS TO THE BEST OF OUR KNOWLEDGE AND BELIEF THAT THE DRAINAGE OF SURFACE WATERS WILL NOT BE CHANGED BY THE CONSTRUCTION OF THIS SUBDIVISION OR ANY PART THEREOF, OR THAT IF SUCH SURFACE WATER DRAINAGE WILL BE CHANGED, REASONABLE PROVISIONS WILL HAVE BEEN MADE FOR COLLECTION AND DIVERSION OF SUCH SURFACE WATERS INTO PUBLIC AREAS, OR DRAINS WHICH THE SUBDIVIDER HAS THE RIGHT TO USE, AND THAT SUCH SURFACE WATERS WILL BE PLANNED FOR IN ACCORDANCE WITH GENERALLY ACCEPTED ENGINEERING PRACTICES SO AS TO REDUCE THE LIKELIHOOD OF DAMAGE TO THE ADJOINING	MAPPING 8 STATE OF ILI COUNTY OF ST	LINOIS)) SS. CLAIR)	ERTIFICATE	DAY OF	, 2016.
STATE OF ILLINOIS) SS. COUNTY OF ST. CLAIR) WE, THE UNDERSIGNED, OWNER AND ENGINEER, HEREBY WITNESS TO THE BEST OF OUR KNOWLEDGE AND BELIEF THAT THE DRAINAGE OF SURFACE WATERS WILL NOT BE CHANGED BY THE CONSTRUCTION OF THIS SUBDIVISION OR ANY PART THEREOF, OR THAT IF SUCH SURFACE WATER DRAINAGE WILL BE CHANGED, REASONABLE PROVISIONS WILL HAVE BEEN MADE FOR COLLECTION AND DIVERSION OF SUCH SURFACE WATERS INTO PUBLIC AREAS, OR DRAINS WHICH THE SUBDIVIDER HAS THE RIGHT TO USE, AND THAT SUCH SURFACE WATERS WILL BE PLANNED FOR IN ACCORDANCE WITH GENERALLY ACCEPTED ENGINEERING PRACTICES SO AS TO REDUCE THE LIKELIHOOD OF DAMAGE TO THE ADJOINING	MAPPING 8 STATE OF ILI COUNTY OF ST	LINOIS)) SS. CLAIR)	TTING ON THIS		, 2016.
STATE OF ILLINOIS) SS. COUNTY OF ST. CLAIR) WE, THE UNDERSIGNED, OWNER AND ENGINEER, HEREBY WITNESS TO THE BEST OF OUR KNOWLEDGE AND BELIEF THAT THE DRAINAGE OF SURFACE WATERS WILL NOT BE CHANGED BY THE CONSTRUCTION OF THIS SUBDIVISION OR ANY PART THEREOF, OR THAT IF SUCH SURFACE WATER DRAINAGE WILL BE CHANGED, REASONABLE PROVISIONS WILL HAVE BEEN MADE FOR COLLECTION AND DIVERSION OF SUCH SURFACE WATERS INTO PUBLIC AREAS, OR DRAINS WHICH THE SUBDIVIDER HAS THE RIGHT TO USE, AND THAT SUCH SURFACE WATERS WILL BE PLANNED FOR IN ACCORDANCE WITH GENERALLY ACCEPTED ENGINEERING PRACTICES SO AS TO REDUCE THE LIKELIHOOD OF DAMAGE TO THE ADJOINING	MAPPING 8 STATE OF ILI COUNTY OF ST	LINOIS)) SS. CLAIR)	TTING ON THIS		, 2016.
) SS. COUNTY OF ST. CLAIR WE, THE UNDERSIGNED, OWNER AND ENGINEER, HEREBY WITNESS TO THE BEST OF OUR KNOWLEDGE AND BELIEF THAT THE DRAINAGE OF SURFACE WATERS WILL NOT BE CHANGED BY THE CONSTRUCTION OF THIS SUBDIVISION OR ANY PART THEREOF, OR THAT IF SUCH SURFACE WATER DRAINAGE WILL BE CHANGED, REASONABLE PROVISIONS WILL HAVE BEEN MADE FOR COLLECTION AND DIVERSION OF SUCH SURFACE WATERS INTO PUBLIC AREAS, OR DRAINS WHICH THE SUBDIVIDER HAS THE RIGHT TO USE, AND THAT SUCH SURFACE WATERS WILL BE PLANNED FOR IN ACCORDANCE WITH GENERALLY ACCEPTED ENGINEERING PRACTICES SO AS TO REDUCE THE LIKELIHOOD OF DAMAGE TO THE ADJOINING	MAPPING & STATE OF ILI COUNTY OF ST APPROVED BY	LINOIS)) SS. CLAIR) MAPPING AND PLA	TTING ON THIS		, 2016.
WE, THE UNDERSIGNED, OWNER AND ENGINEER, HEREBY WITNESS TO THE BEST OF OUR KNOWLEDGE AND BELIEF THAT THE DRAINAGE OF SURFACE WATERS WILL NOT BE CHANGED BY THE CONSTRUCTION OF THIS SUBDIVISION OR ANY PART THEREOF, OR THAT IF SUCH SURFACE WATER DRAINAGE WILL BE CHANGED, REASONABLE PROVISIONS WILL HAVE BEEN MADE FOR COLLECTION AND DIVERSION OF SUCH SURFACE WATERS INTO PUBLIC AREAS, OR DRAINS WHICH THE SUBDIVIDER HAS THE RIGHT TO USE, AND THAT SUCH SURFACE WATERS WILL BE PLANNED FOR IN ACCORDANCE WITH GENERALLY ACCEPTED ENGINEERING PRACTICES SO AS TO REDUCE THE LIKELIHOOD OF DAMAGE TO THE ADJOINING	MAPPING & STATE OF ILI COUNTY OF ST APPROVED BY	LINOIS) SS. CLAIR) MAPPING AND PLA	TTING ON THIS		, 2016.
OF OUR KNOWLEDGE AND BELIEF THAT THE DRAINAGE OF SURFACE WATERS WILL NOT BE CHANGED BY THE CONSTRUCTION OF THIS SUBDIVISION OR ANY PART THEREOF, OR THAT IF SUCH SURFACE WATER DRAINAGE WILL BE CHANGED, REASONABLE PROVISIONS WILL HAVE BEEN MADE FOR COLLECTION AND DIVERSION OF SUCH SURFACE WATERS INTO PUBLIC AREAS, OR DRAINS WHICH THE SUBDIVIDER HAS THE RIGHT TO USE, AND THAT SUCH SURFACE WATERS WILL BE PLANNED FOR IN ACCORDANCE WITH GENERALLY ACCEPTED ENGINEERING PRACTICES SO AS TO REDUCE THE LIKELIHOOD OF DAMAGE TO THE ADJOINING	MAPPING 8 STATE OF ILI COUNTY OF ST APPROVED BY OWNER/EN STATE OF ILI	LINOIS) SS. CLAIR) MAPPING AND PLA MGINEER'S CE LINOIS) SS.	TTING ON THIS		, 2016.
THEREOF, OR THAT IF SUCH SURFACE WATER DRAINAGE WILL BE CHANGED, REASONABLE PROVISIONS WILL HAVE BEEN MADE FOR COLLECTION AND DIVERSION OF SUCH SURFACE WATERS INTO PUBLIC AREAS, OR DRAINS WHICH THE SUBDIVIDER HAS THE RIGHT TO USE, AND THAT SUCH SURFACE WATERS WILL BE PLANNED FOR IN ACCORDANCE WITH GENERALLY ACCEPTED ENGINEERING PRACTICES SO AS TO REDUCE THE LIKELIHOOD OF DAMAGE TO THE ADJOINING	MAPPING 8 STATE OF ILI COUNTY OF ST APPROVED BY OWNER/EN STATE OF ILI	LINOIS) SS. CLAIR) MAPPING AND PLA MGINEER'S CE LINOIS) SS.	TTING ON THIS		, 2016.
DIVERSION OF SUCH SURFACE WATERS INTO PUBLIC AREAS, OR DRAINS WHICH THE SUBDIVIDER HAS THE RIGHT TO USE, AND THAT SUCH SURFACE WATERS WILL BE PLANNED FOR IN ACCORDANCE WITH GENERALLY ACCEPTED ENGINEERING PRACTICES SO AS TO REDUCE THE LIKELIHOOD OF DAMAGE TO THE ADJOINING	STATE OF ILI COUNTY OF ST APPROVED BY STATE OF ILI COUNTY OF ST WE, THE UNDER OF OUR KNOWN	LINOIS) SS. CLAIR) MAPPING AND PLA MINOIS) SS. CLAIR) RSIGNED, OWNER ALEDGE AND BELIEF	ERTIFICATE SI AND ENGINEER, HE THAT THE DRAIN.	EREBY WITNESS TAGE OF SURFACE	O THE BEST WATERS WILL
PRACTICES SO AS TO REDUCE THE LIKELIHOOD OF DAMAGE TO THE ADJOINING	MAPPING & STATE OF ILI COUNTY OF ST APPROVED BY STATE OF ILI COUNTY OF ST WE, THE UNDER OF OUR KNOWN NOT BE CHANG THEREOF, OR T	LINOIS) SS. CLAIR) MAPPING AND PLA MAPPING AND PLA LINOIS) SS. CLAIR) RSIGNED, OWNER A LEDGE AND BELIEF SED BY THE CONST THAT IF SUCH SUR	ERTIFICATE AND ENGINEER, HE THAT THE DRAIN, RUCTION OF THIS REACE WATER DRAI	GNATURE EREBY WITNESS TAGE OF SURFACE SUBDIVISION OR NAGE WILL BE C	O THE BEST WATERS WILL ANY PART HANGED,
PROPERTY BECAUSE OF THE CONSTRUCTION OF THE SUBDIVISION.	MAPPING & STATE OF ILI COUNTY OF ST APPROVED BY STATE OF ILI COUNTY OF ST WE, THE UNDER OF OUR KNOWN NOT BE CHANG THEREOF, OR THEREOF, OR THEREOF, OF THE SUBDIVIDER THE SUBDIVIDER OF OUR SUBDIVIDER THE SUBDIVIDER THE SUBDIVIDER	LINOIS) SS. CLAIR) MAPPING AND PLATE INDIS) SS. CLAIR) RSIGNED, OWNER ALEDGE AND BELIEF SED BY THE CONSTITHAT IF SUCH SUR ROVISIONS WILL HAS SUCH SURFACE WAR HAS THE RIGHT	ERTIFICATE AND ENGINEER, HE THAT THE DRAIN, TRUCTION OF THIS REACE WATER DRAIN AVE BEEN MADE FATERS INTO PUBLI TO USE, AND THE	EREBY WITNESS TAGE OF SURFACE SUBDIVISION OR NAGE WILL BE COR COLLECTION C AREAS, OR DRAT SUCH SURFACE	O THE BEST WATERS WILL ANY PART HANGED, AND AINS WHICH E WATERS
APPROVED OF THE PROJECT.	MAPPING 8 STATE OF ILI COUNTY OF ST APPROVED BY STATE OF ILI COUNTY OF ST WE, THE UNDER OF OUR KNOWN OF SUB CHANG THEREOF, OR THE OR THE OR THEREOF, OR THE OR THEREOF, OR THE OR THE OR THE OR	LINOIS) SS. CLAIR) MAPPING AND PLA MAPPING AND PLA MAPPING AND PLA LENOIS) SS. CLAIR) RSIGNED, OWNER A LEDGE AND BELIEF ED BY THE CONST THAT IF SUCH SUR ROVISIONS WILL HA SUCH SURFACE WA ROVISIONS WILL HA SUCH SURFACE WA R HAS THE RIGHT NED FOR IN ACCOR AS TO REDUCE TH	ERTIFICATE AND ENGINEER, HE THAT THE DRAINA RUCTION OF THIS REACE WATER DRAINA AVE BEEN MADE FATERS INTO PUBLI TO USE, AND THA RDANCE WITH GENI HE LIKELIHOOD OF ISTRUCTION OF TH	EREBY WITNESS TAGE OF SURFACE SUBDIVISION OR NAGE WILL BE COR COLLECTION CAREAS, OR DRAT SUCH SURFACE BAMAGE TO THE SUBDIVISION.	O THE BEST WATERS WILL ANY PART HANGED, AND AINS WHICH E WATERS D ENGINEERING E ADJOINING
WELLOVED OF THE PROOFOL.	MAPPING 8 STATE OF ILI COUNTY OF ST APPROVED BY STATE OF ILI COUNTY OF ST WE, THE UNDER OF OUR KNOWN OF OUR KNOWN OF ECHANG THEREOF, OR TO REASONABLE PR DIVERSION OF THE SUBDIVIDER WILL BE PLANN PRACTICES SO PROPERTY BEC. ALL REQUIRED	LINOIS) SS. CLAIR) MAPPING AND PLA MAPPING AND PLA MAPPING AND PLA LINOIS) SS. CLAIR) RSIGNED, OWNER A LEDGE AND BELIEF SED BY THE CONST THAT IF SUCH SUR ROVISIONS WILL HA SUCH SURFACE WA R HAS THE RIGHT NED FOR IN ACCOR AS TO REDUCE TH AUSE OF THE CON AND APPLICABLE	ERTIFICATE AND ENGINEER, HE THAT THE DRAINA RUCTION OF THIS REACE WATER DRAINA AVE BEEN MADE FATERS INTO PUBLI TO USE, AND THA RDANCE WITH GENI HE LIKELIHOOD OF ISTRUCTION OF TH	EREBY WITNESS TAGE OF SURFACE SUBDIVISION OR NAGE WILL BE COR COLLECTION CAREAS, OR DRAT SUCH SURFACE BAMAGE TO THE SUBDIVISION.	O THE BEST WATERS WILL ANY PART HANGED, AND AINS WHICH E WATERS D ENGINEERING E ADJOINING

ENGINEER

ST. CLAIR COUNTY RECORDER OF DEEDS CERTIFICATE

THIS INSTRUMENT NO. _____ WAS FILED FOR RECORD IN THE

_____, A.D., 20___, AT ____O'CLOCK __.M.,

OFFICE OF ST. CLAIR COUNTY RECORDER OF DEEDS ON THE _____ DAY OF

AND RECORDED IN BOOK _____ OF PLATS ON PAGE____ AS

STATE OF ILLINOIS

COUNTY OF ST. CLAIR

RECORDER OF DEEDS

DOCUMENT NO. _____.

ENGINEER'S CERTIFICATE

THIS IS TO CERTIFY THAT ALL REQUIRED AND APPLICABLE AGENCIES WERE PROPERLY NOTIFIED AND APPROVED OF THE PROJECT, AND THESE AGENCY NOTIFICATIONS SHALL INCLUDE: ILLINOIS HISTORIC PRESERVATION AGENCY (IHPA); ILLINOIS DEPARTMENT OF NATURAL RESOURCES (IDNR — ENDANGERED SPECIES); ILLINOIS DEPARTMENT OF NATURAL RESOURCES (IDNR — STREAM HYDRAULICS); NATURAL RESOURCE CONSERVATION SERVICE (NRCS); U.S. ARMY CORPS OF ENGINEERS (USACE — CLEAN WATER ACT — STREAM HYDRAULICS); ILLINOIS ENVIRONMENTAL PROTECTION AGENCY (IEPA — STORM WATER PERMIT); ST. CLAIR COUNTY DEPARTMENT OF ROADS AND BRIDGES (ENTRANCE PERMIT); ILLINOIS DEPARTMENT OF TRANSPORTATION DIVISION OF HIGHWAYS (IDOT — ENTRANCE PERMIT); U.S. DEPARTMENT OF AGRICULTURE (USDA — PRIME FARM LAND).

WOOLPERT, INC.

DAVID M. DILLOW
PROFESSIONAL ENGINEER 062-047964
STATE OF ILLINOIS
LICENSE EXPIRES NOVEMBER 30, 2017

WOOLPERT, INC.
ILLINOIS PROFESSIONAL DESIGN FIRM REGISTRATION NUMBER 184-001393

NOTES

DISTANCES ARE SHOWN IN FEET AND DECIMAL PARTS THEREOF.
 NO DIMENSION SHALL BE ASSUMED BY SCALE MEASUREMENT HEREON.
 THE BASIS OF MEASURED BEARINGS SHOWN HEREON IS THE ILLINOIS STATE PLANE COORDINATE SYSTEM WEST ZONE; FIPS ZONE 1202; (NAD 83).

4. THIS PROPOSED SUBDIVISION WAS PREVIOUSLY ANNEXED TO THE CITY OF O'FALLON.

5. ALL EASEMENTS SHOWN HEREON ARE GRANTED FOR PUBLIC AND PRIVATE UTILITIES.
6. SUBDIVISION SHALL BE MONUMENTED PER STATE STATUES WITH 5/8"x24" IRON RODS.

7. THE MINIMUM FIRST FLOOR OF EACH BUILDING OR STRUCTURE LOCATED ADJACENT TO OR IN THE VICINITY OF A STORM SEWER PIPE OR APPURTENANT STRUCTURE SHALL BE ESTABLISHED TO ACCOMMODATE THE HEADWATER THAT MAY BE DEVELOPED DURING THE ONE—HUNDRED (100) YEAR STORM EVENT.

8. ALL EASEMENTS SHALL BE MAINTAINED BY THE LOT OWNER OR FULFORD HOMES HOMEOWNERS' ASSOCIATION.

9. NO FENCES, SHEDS, WOOD PILES, ETC. TO BE CONSTRUCTED WITHIN ANY DRAINAGE EASEMENTS.

10. THE STREET RIGHTS—OF—WAY SHOWN WITHIN THIS PLAT ARE HEREBY GRANTED TO THE CITY OF O'FALLON.

11. THIS SURVEY DOES NOT CONSTITUTE A TITLE SEARCH BY WOOLPERT, INC. ALL INFORMATION REGARDING RECORD EASEMENTS AND OTHER DOCUMENTS THAT MAY AFFECT THE QUALITY OF THE TITLE TO THE SUBJECT TRACT IS BASED UPON BENCHMARK TITLE COMPANY COMMITMENT FOR TITLE INSURANCE, FILE NO. 153384BMT WITH AN EFFECTIVE DATE OF MARCH 9, 2015.

12. THE ERROR OF CLOSURE OF THIS PLAT IN NOT MORE THAN ONE (1) FOOT IN FIVE THOUSAND (5.000) FFFT.

SURVEYOR'S CERTIFICATE

THIS IS TO CERTIFY THAT I, STEPHEN R. KREGER, ILLINOIS PROFESSIONAL LAND SURVEYOR NO. #35-002985, AT THE REQUEST OF THE OWNER(S) THEREOF, HAVE SURVEYED, SUBDIVIDED AND PLATTED THE FOLLOWING DESCRIBED PROPERTY:

PART OF THE SOUTH HALF OF THE SOUTHEAST QUARTER OF SECTION 18, TOWNSHIP 2 NORTH, RANGE 7 WEST OF THE 3RD PRINCIPAL MERIDIAN, ST CLAIR COUNTY, ILLINOIS, REFERENCE BEING HAD TO THE PLAT THEREOF RECORDED IN THE RECORDERS OFFICE OF ST. CLAIR COUNTY, ILLINOIS, IN BOOK OF PLATS "A", PAGE 262, BEING MORE PARTICULARLY DESCRIBED AS FOLLOWS:

COMMENCING AT A POINT BEING NORTH 89°41'03" WEST, A DISTANCE OF 40.00 FEET FROM THE PIPE MARKING THE SOUTHEAST CORNER OF SAID SECTION 18, SAID POINT BEING ON THE WESTERLY RIGHT OF WAY LINE OF COUNTY HIGHWAY NO. 43, KNOWN AS THE O'FALLON TROY ROAD OR NORTH LINCOLN AVENUE; THENCE NORTH 00°18'57" EAST ALONG SAID RIGHT OF WAY LINE, A DISTANCE OF 350.00 FEET; THENCE NORTH 89°47'09" WEST, A DISTANCE OF 383.00 FEET TO THE POINT OF BEGINNING OF THE TRACT HEREIN DESCRIBED; FROM SAID POINT OF BEGINNING; THENCE NORTH 89°47'09" WEST, A DISTANCE OF 723.13 FEET TO THE

EAST LINE OF ILLINI TRAILS, REFERENCE BEING HAD TO THE PLAT RECORDED IN THE RECORDERS OFFICE OF ST. CLAIR COUNTY, ILLINOIS, AS DOCUMENT A02071941;
THENCE NORTH 00°19'30" EAST, A DISTANCE OF 983.49 FEET ALONG THE EAST LINE OF SAID ILLINI TRAILS TO THE SOUTHERLY RIGHT OF WAY LINE OF KYLE ROAD, FORMERLY KNOWN AS BECHTEL ROAD AND SMILEY ROAD, REFERENCE BEING HAD TO THE PLAT THEREOF RECORDED IN THE AFORESAID RECORDERS OFFICE IN BOOK OF PLATS "45" ON PAGE 65; THENCE EASTERLY ALONG SAID SOUTHERLY RIGHT OF WAY, SAID RIGHT OF WAY BEING A CURVE TO THE RIGHT HAVING A RADIUS OF 24,582.11 FEET, A LENGTH OF 51.80 FEET, AND A CHORD BEARING SOUTH 89°28'32" EAST TO A POINT OF

THENCE CONTINUING ALONG SAID RIGHT OF WAY, SOUTH 89°24'54" EAST, A DISTANCE OF 408.27 FEET; THENCE SOUTH 13°14'47" EAST, A DISTANCE OF 218.54 FEET; THENCE WESTERLY, 77.53 FEET ALONG A CURVE TO THE LEFT HAVING A RADIUS OF 373.00 FEET, SUBTENDED BY A LONG CHORD HAVING A BEARING OF SOUTH 70°48'38" WEST AND A LENGTH OF 77.39

THENCE SOUTH 25°08'38" EAST, A DISTANCE OF 120.00 FEET; THENCE SOUTH 56°39'32" WEST, A DISTANCE OF 72.15 FEET; THENCE SOUTH 40°15'51" WEST A DISTANCE OF 72.15 FEET; THENCE SOUTH 15°18'41" WEST, A DISTANCE OF 155.98 FEET; THENCE SOUTH 00°00'00" EAST, A DISTANCE OF 54.00 FEET; THENCE NORTH 90°00'00" WEST, A DISTANCE OF 15.31 FEET; THENCE SOUTH 00°18'37" WEST, A DISTANCE OF 125.79 FEET;

THENCE SOUTH 89°43'33" EAST, A DISTANCE OF 79.29 FEET;

THENCE SOUTH 62°33'46" EAST, A DISTANCE OF 412.61 FEET;
THENCE SOUTH 00°12'51" WEST, A DISTANCE OF 19.84 FEET TO SAID POINT OF BEGINNING, CONTAINING
9.13 ACRES +/-.

I FURTHER HEREBY CERTIFY THAT THE FOREGOING PROPERTY FALLS WITHIN THE CORPORATE LIMITS OF THE CITY OF O'FALLON, WHICH HAS ADOPTED A CITY PLAN AND IS EXERCISING THE SPECIAL POWERS AUTHORIZED BY DIVISION 12 OF ARTICLE 11 OF THE ILLINOIS MUNICIPAL CODE. IN ACCORDANCE WITH S.B. 908—P.A. 85— 267, I FURTHER CERTIFY THAT NO PART OF THE PROPERTY COVERED BY THIS SUBDIVISION IS LOCATED WITHIN A SPECIAL FLOOD HAZARD AREA AS IDENTIFIED BY THE FEDERAL EMERGENCY MANAGEMENT AGENCY. AS SHOWN ON FIRM MAP, COMMUNITY PANEL NO. 17163C0206D, DATED NOVEMBER 5, 2003.

I FURTHER HEREBY CERTIFY THAT ALL SUBDIVISION MONUMENTS WILL BE SET AND I HAVE DESCRIBED THEM ON THIS FINAL PLAT AS REQUIRED BY THE PLAT ACT (765 ILCS 205/). THE EXTERIOR MONUMENTS HAVE BEEN SET AND THE INTERIOR MONUMENTS WILL BE SET WITHIN 12 MONTHS OF THE RECORDING OF THIS PLAT AS PROVIDED BY STATE STATUTE.

THIS SURVEY MEETS THE CURRENT "ILLINOIS MINIMUM STANDARDS FOR PROPERTY BOUNDARY SURVEYS".

GIVEN UNDER MY HAND AND SEAL THIS ____ DAY OF ______, 20___, A.D.

WOOLPERT, INC.

STEPHEN R. KREGER
PROFESSIONAL LAND SURVEYOR #35-002985
STATE OF ILLINOIS
LICENSE EXPIRES NOVEMBER 30, 2016

WOOLPERT, INC.
ILLINOIS PROFESSIONAL DESIGN FIRM REGISTRATION NUMBER 184-001393



 DATE
 02/04/16

 SCALE
 AS SHOWN

 DES.
 SRK

 DR.
 PTK

 CKD.
 SRK

 3/21/16
 REVISED PER CITY COMIN

1815 South Meyers Ros Suite 120 P Oakbrook Terrace, IL 60 630.424.9080 FAX: 630.495.3731

WOOLPERT

DESIGN | GEOSPATIAL | INFRASTRUCTURE

ON PHASE 1 T QUARTER OF SECTION 18, RD PRINCIPAL MERIDIAN,

H, RANGE 7 WEST OF THE 3RD PRIST. CLAIR COUNTY, ILLINOIS.

SUBDIVISION PLAT

A PART OF THE SOUTH HALF O TOWNSHIP 2 NORTH, RANGE

SHEET NO.

2 of 2



CITY COUNCIL AGENDA ITEM

To: Mayor Graham and City Council

From: Ted Shekell, Community Development Director

Walter Denton, City Administrator

Date: April 4, 2016

Subject: Resubdivision of Lake at St. Ellen's Plaza Final Plat (1st Reading)

List of committees that have reviewed: At the March 28, 2016 Community Development Committee meeting, the committee reviewed the final plat. The committee discussed the final plat and recommended approval with a vote of 4-0.

Background

The applicant, Lake St. Ellen, LLC, is proposing a Final Plat to resubdivide 5.18 acres of a previously approved and constructed 6-lot business park known as Lake at St. Ellen's Plaza. The applicant is seeking approval of a final plat to resubdivide the 6 commercial lots into 10 lots for duplexes/villas (20 total dwelling units). The property was rezoned in 2015 to permit the duplexes. The lot sizes range from 19,000 square feet to 31,500 square feet with an average lot size of 22,420 square feet.

The property is located on the west side of Old Collinsville Road, south of Highway 50. The property was rezoned in 2000 to B-1(P) as a part of a larger mixed use development, including the 6-lot business park and 67 duplex/villa lots (134 dwelling units). The property where the commercial uses were proposed was rezoned in 2015 to permit the duplexes. The majority of the infrastructure and utilities associated with the subdivision has been constructed. The street is constructed in 50-foot right-of-way with 30 feet of pavement back of curb to back of curb. The development is serviced by an existing 8-inch water line (City of O'Fallon) and an 8-inch sanitary sewer line (Caseyville Township).

Legal Considerations, if any: None

Budget Impact: None

Staff Recommendation: Community Development and Public Work staff recommends the Lake at St. Ellen's Plaza Final Plat for approval, subject to final review of the improvements plans.

CITY OF O'FALLON, ILLINOIS	
ORDINANCE NO.	

AN ORDINANCE APPROVAL THE FINAL PLAT OF LAKE AT ST. ELLEN'S PLAZA

WHEREAS, the City of O'Fallon Community Development and Public Work Departments have reviewed and subsequently recommend the Final Plat and associated improvement plans for the Lake at St. Ellen's Plaza subdivision; and

WHEREAS, on March 28, 2016, the Community Development Committee of the City Council reviewed the final plat and recommended approval with a vote of 4-0; and

WHEREAS, the City Council has reviewed the Final Plat and finds it acceptable and to the public benefit.

NOW, THEREFORE, BE IT ORDAINED BY THE MAYOR AND CITY COUNCIL OF THE CITY OF O'FALLON, ST. CLAIR COUNTY, ILLINOIS AS FOLLOWS:

Section 1. That the final plat of Lake at St. Ellen's Plaza attached hereto as Exhibit A, be accepted and approved.

Section 2. That the City Clerk be and is hereby directed to file with the Recorder of Deeds of St. Clair County, Illinois, a copy of this Ordinance, along with a copy of the plat. The recording expense shall be borne by the person(s) requesting approval of the plat.

Upon its passage and approval, this Ordinance shall be in full force and effect ten (10) days after its publication in pamphlet form as required by law.

	Passed by the City Council this	day of	2016.	
	********	*****		
ATTEST:	Ap	oproved by the Ma	ayor this	_ day
(seal)	of		2016.	
Philip A. Goodwin,	City Clerk Ga	ary L. Graham, M	ayor	

ROLL	Roach	Bennett	Marsh	Smallheer	Holden	Cozad	Gerrish	SUB	SUM OF
CALL:								TOTALS	TOTALS
Aye									
Nay									
Absont									

Mouser

Hagarty

Drolet

SUB TOTALS

ROLL CALL:


Aye Nay Absent McCoskey

Meile

Kueker

Albrecht

S16-03: Lake at St. Ellen's Plaza - Resubdivision

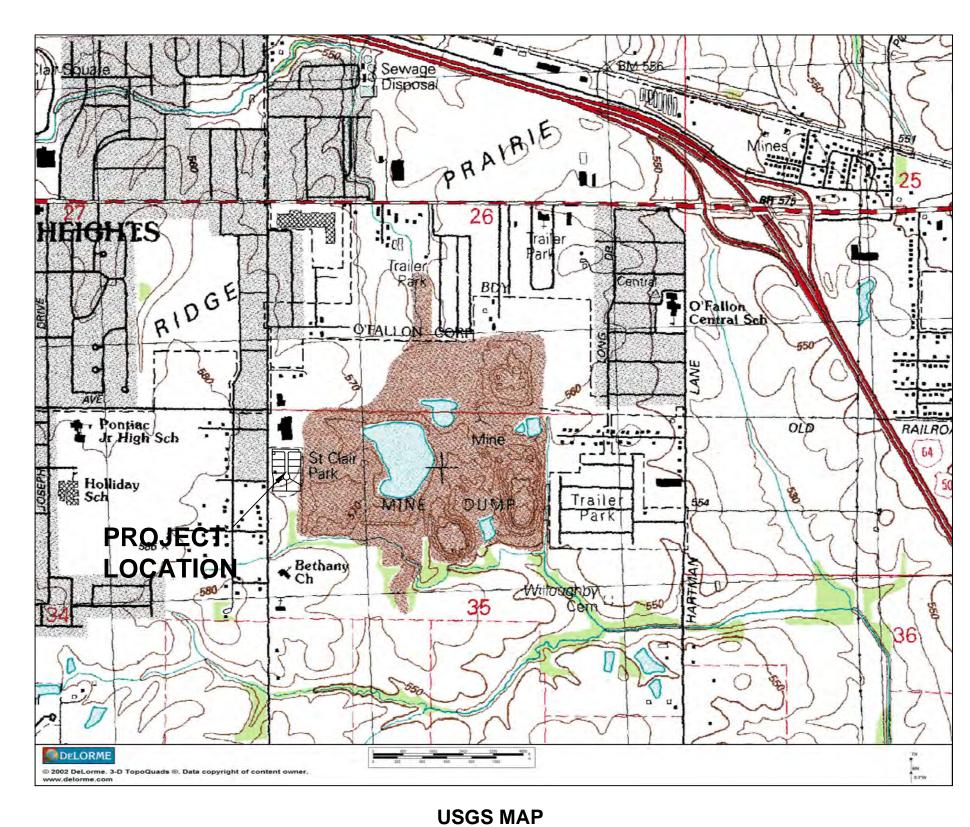




Subject Property 0 45 90 180 270 360 Feet







LIST OF UTILITIES

TELEPHONE - AT&T 203 GOETHE STREET COLLINSVILLE, ILLINOIS 62234 PHONE: 618-346-6490

ELECTRIC - ILLINOIS POWER COMPANY P.O. BOX 428

WATER - CITY OF O'FALLON 255 SOUTH LINCOLN AVE. BELLEVILLE, ILLINOIS 62222 O'FALLON, ILLINOIS 62269 PHONE: 618-624-4500 PHONE: 618-236-6248

ILLINOIS POWER COMPANY P.O. BOX 428 BELLEVILLE, ILLINOIS 62222 PHONE: 618-236-6248

SEWER - CASEYVILLE TOWNSHIP SEWER SYSTEM 1 ECOLOGY DRIVE O'FALLON, ILLINOIS 62269 PHONE: 618-632-2414

CABLE T.V. - CHARTER COMMUNICATIONS 317 WEST MAIN STREET BELLEVILLE, ILLINOIS 62220 PHONE: 618-222-3116

PRELIMINARY PLANS FOR

RESUBDIVISION OF LAKE ST. ELLEN PLAZA

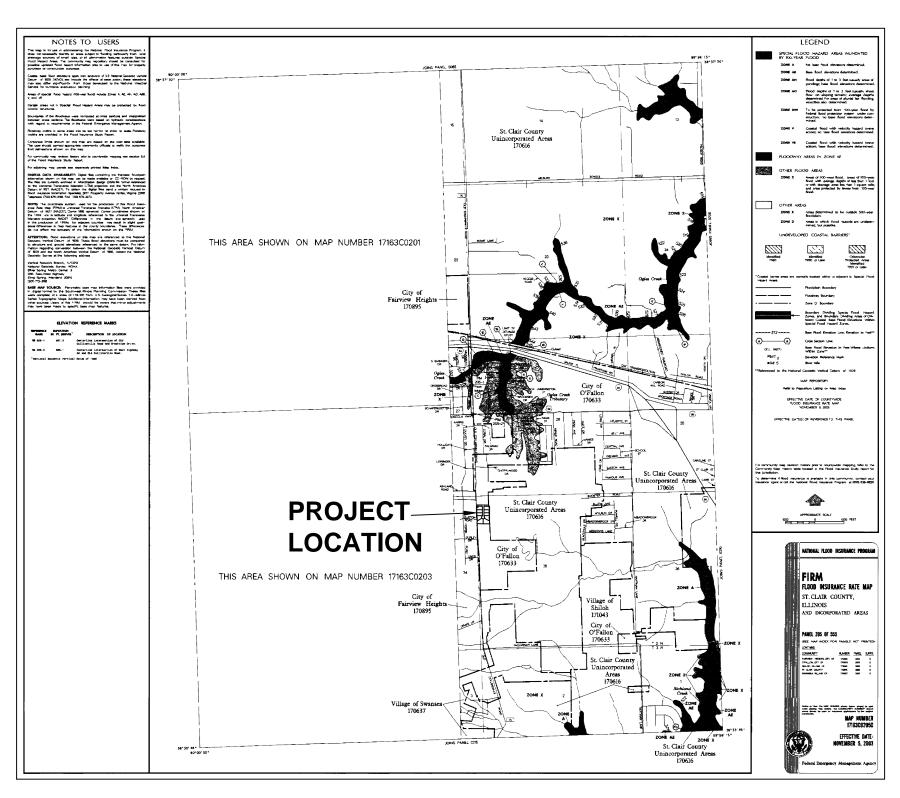
PART OF THE NORTHWEST QUARTER OF SECTION 35, TOWNSHIP 2 NORTH, RANGE 8 WEST OF THE 3RD P.M., CITY OF O'FALLON, ST. CLAIR COUNTY, ILLINOIS REF.: P.B. 103, PG. 57

PROPOSED ZONING - MR-1

JUNE 5, 2015

INDEX OF SHEETS

SHEET 1 - COVER SHEET SHEET 2 - PRELIMINARY PLAT



CITY COUNCIL APPROVAL

The Preliminary Site Plan for RESUBDIVISION OF LAKE ST. ELLEN PLAZA was approved by the City Council of the City of O'Fallon, Illinois on the ____ day of _ Mayor City Clerk Date

SITE ADDRESS:

O'FALLON, IL 62269

EXISTING ZONING: **B-1(P)**

PROPOSED ZONING: MR-1(P)

BUILDING INFO:

10 RESIDENTIAL LOTS:

TOTAL GROSS AREA: 5.18 ac. PROPOSED R.O.W. 0.93 ac. **RESIDENTIAL LOT** 4.22 ac. **COMMON AREA** 0.03 ac.

APPLICANT & CONTRACT OWNER:

LAKE ST. ELLEN, LLC **100 REGENCY CENTRE COLLINSVILLE, ILLINOIS 62234** PH: (618) 346-7878 FAX: 618-346-7877

ENGINEER / SURVEYOR:

NETEMEYER ENGINEERING ASSOCIATES, INC. 3300 HIGHLINE ROAD **AVISTON, ILLINOIS 62216-1018** PH: 618-228-7816 FAX: 618-228-7900

REVISIONS DATE

ENGINEER

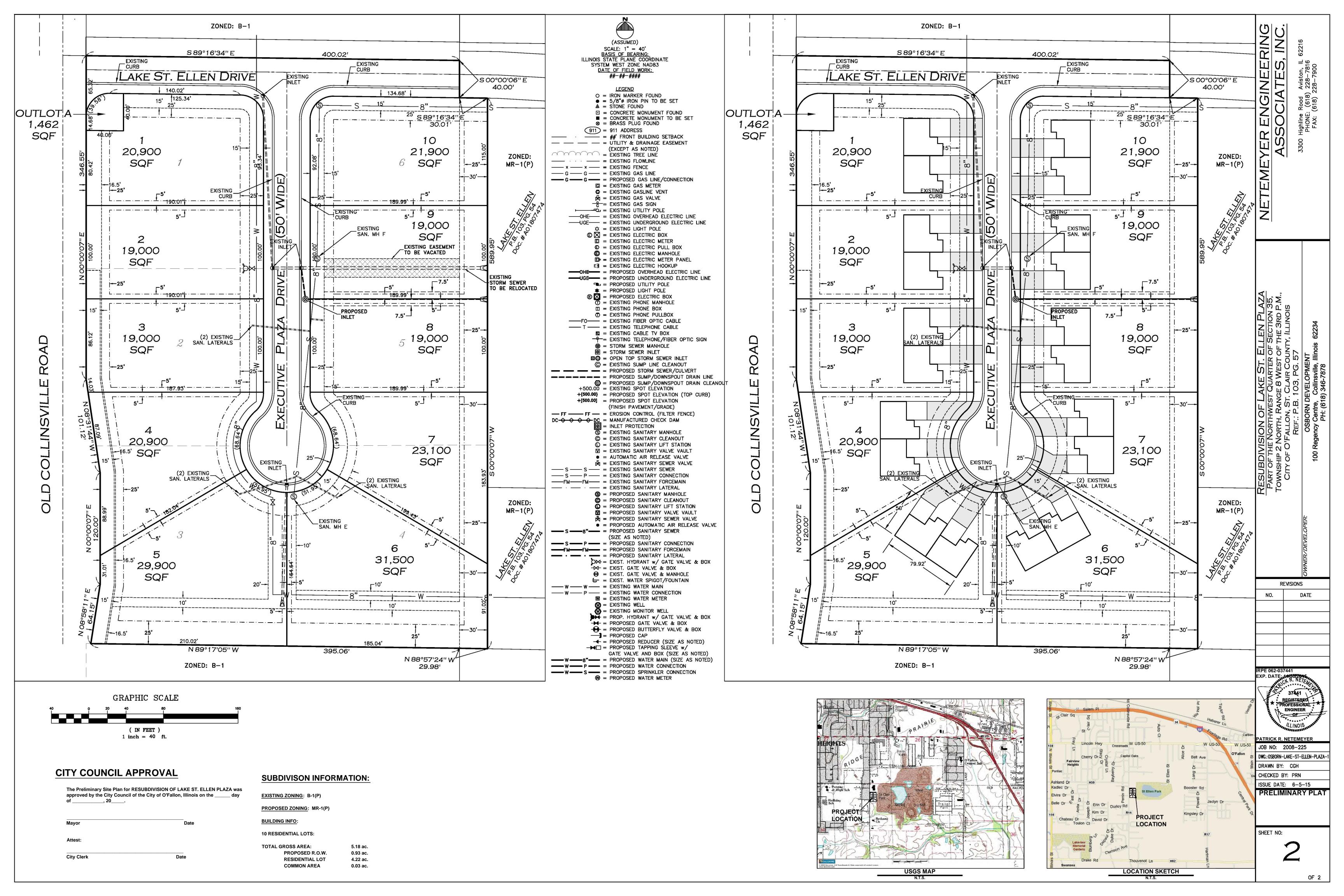
PATRICK R. NETEMEYER JOB NO: 2008-225 DWG.: OSBORN-LAKE-ST-ELLEN-PLAZA-DRAWN BY: CGH

CHECKED BY: PRN

ISSUE DATE: 6-5-15 COVER SHEET

SHEET NO:

J.U.L.I.E. - 1-800-892-0123



- FINAL PLAT - MARCH 2016 -RESUBDIVISION OF

LAKE ST. ELLEN PLAZA

PART OF THE NORTHWEST QUARTER OF SECTION 35, TOWNSHIP 2 NORTH, RANGE 8 WEST OF THE 3RD P.M., CITY OF O'FALLON, ST. CLAIR COUNTY, ILLINOIS REF.: P.B. 103, PG. 57

PERIMETER DESCRIPTION:

Lake St. Ellen Plaza as recorded in Plat Book 103, page 57 of the St. Clair County, Illinois records lying in the Northwest Quarter of Section 35, Township 2 North, Range 8 West of the 3rd P.M., City of O'Fallon, St. Clair County, Illinois, described as follows: Commencing at the Northwest corner of said Northwest 1/4; thence, S.00°00'09"W. (bearing assumed) along the West line of said Northwest 1/4, 495.05 feet to the Westerly extension of the North line of said Lake St. Ellen Plaza; thence, collinear with said North line of Lake St. Ellen Plaza, S.8916'34"E., 25.00 feet to the East R.O.W. of Old Collinsville Road said point being the Northwest corner of said Lake St. Ellen Plaza being the point of beginning; thence, continuing along said North line of Lake St. Ellen Plaza,

S.8916'34"E., 400.02 feet to the Northeast corner of said Lake St. Ellen Plaza said point being on the West line of Lake St. Ellen as recorded in Plat Book 103, page 54 of the St. Clair County, Illinois records; thence, along said West line of Lake St. Ellen, S.00°00'06"E., 40.00 feet; thence, continuing along said West line of Lake St. Ellen, S.89°16'34"E., 30.01 feet; thence, continuing along said West line of Lake St. Ellen, S.00°00'07"W., 589.95 feet to the Southeast corner of said Lake St. Ellen Plaza; thence, along the South line of said Lake St. Ellen Plaza, N.88°57'24"W., 29.98 feet; thence, continuing along said South line of Lake St. Ellen Plaza, N.89°17'05"W., 395.06 feet to the Southwest corner of said Lake St. Ellen Plaza being on said East R.O.W. line of Old Collinsville Road; thence, along said East R.O.W. line of Old Collinsville Road, N.08°58'11"E., 64.15 feet; thence, continuing along said East R.O.W. line of Old Collinsville Road as follows: N.00°00'07"E., 120.00 feet; thence, N.08°31'44"W., 101.12 feet; thence, N.00°00'07"E., 346.55 feet to the point of beginning, containing 6.12 acres, more or less.

I, Patrick R. Netemeyer, Illinois Professional Land Surveyor No. 2704, hereby certify that this is a true and correct plat of survey made under my supervision at the request of the owners. I further certify that the tract shown hereon is within the City of O'Fallon which has adopted a city plan and is exercising the special powers authorized by said Division 12 of Article 11 of the Illinois Municipal Code, and is not within 1-1/2 miles any other city, town or village which has adopted a city plan and is exercising the special powers authorized by said Division12 of Article 11 of the Illinois Municipal Code. I further certify that the property herein described is not within a flood hazard area as indicated by the Federal Emergency Management Agency. It is not warranted that this plat contains complete information regarding dedications, easements, rights of way, encroachments, occupation lines, or other encumbrances that existed prior to the date of this plat. For complete information, a title opinion or commitment for title insurance should be obtained, reviewed, and upon request additional information can be included on this plat.

Given under my hand and seal at 3300 Highline Road, Aviston, Illinois, this_____ ____day of

Patrick R. Netemeyer, I.P.L.S. No. 2704 Expiration Date: November 30, 2016

This professional service conforms to the current Illinois minimum standards for a boundary survey.

State of Illinois County of St. Clair

We, the undersigned, doing business as LAKE ST. ELLEN, a Limited Liability Company, being the owners of the land hereon described, have caused the same to be surveyed and rided in the manner shown by the within plat and said subdivision is to be known as "RESUBDIVISION OF LAKE ST. ELLEN PLAZA". It is not contemplated that any appreciable change will be made in the flow of surface water from said land by the surveying and platting into lots. All rights of way and easements shown hereon are hereby dedicated to the use of the public forever including the release and waiver of the right of homestead under the Homestead Exemption laws of the State of Illinois.

I further certify that the property platted hereon is within O'Fallon Grade School District No. 90, O'Fallon High School District No. 203 and Southwestern Illinois College District No. 522.

In witness whereof the undersigned has set his hand this day of Attest:

Donald P. Osborn, Retail Place, L.L.C. State of Illinois County of St. Clair

I, the undersigned, Notary Public in and for said county in the state aforesaid, do hereby certify that DONALD P. OSBORN and JOSEPH E. OSBORN, of LAKE ST. ELLEN, L.L.C., are personally known to me to be the same persons whose names are subscribed to the foregoing instrument as such owners, appeared before me in person this day and acknowledged that they have signed and delivered the said plat as their own free and voluntary act for the uses and purposes herein set forth.

Retail Place, L.L.C.

Given under my hand and seal this _____day of _____, 20_.

Notary Public

State of Illinois County of St. Clair

I, the undersigned, County Clerk of St. Clair County, Illinois, do hereby certify that I find no unpaid taxes against any of the real estate included within this plat. In witness whereof, I have hereunto set my hand and affixed the seal of my office

County Clerk

State of Illinois County of St. Clair

We, the undersigned, professional engineer for this development and the owner, do hereby state that to the best of our knowledge and belief the drainage of surface waters will not be changed by the construction of this subdivision if completed in accordance with the plans prepared by Netemeyer Engineering Assoc., Inc., latest revision, as approved by the City or, that if such surface water drainage will be changed, reasonable provision has been made for collection and diversion of such surface waters into public areas, or drains which the subdivider has a right to use, and that such surface waters will be planned for in accordance with generally accepted engineering practices so as to reduce the likelihood of damage to the adjoining property because of the construction of this

Donald P. Osborn, Retail Place, L.L.C.

Joseph E. Osborn, Retail Place, L.L.C

Patrick R. Netemeyer I.R.P.E. No. 37441

Expiration Date: November 30, 2017

The approval and certification of this plat by St. Clair County, the City of O'Fallon, the subdivider, and the surveyor / engineer does not obligate them to perform any maintenance of any drainage easement in this subdivision, nor does it obligate them to the acceptance of any storm water drainage way, structure or improvement other than surface drainage structures or improvements having prior approval of the County and City. It is the intent of the County, City, subdivider and surveyor / engineer that the individual lot owners shall maintain that part of any drainage easement shown hereon lying within the boundary of their property.

State of Illinois County of St. Clair

I do hereby certify that the following agencies were properly notified if required and to the best of my knowledge approve this project:

Illinois Historic Preservation Agency (HPA - archaeological) Illinois Department of Natural Resources (IDNR-endangered species)

Illinois Department of Natural Resources - Division of Water Resources (IDNR-DWR — stream hydraulics) Natural Resources Conservation Service (NRCS - land use)

U.S. Army Corps of Engineers (USACE — clean water act/stream hydraulics) Illinois Environmental Protection Agency (IEPA - storm water permit) St. Clair County Department of Roads and Bridges (entrance permit)

Illinois Dept. of Transportation Div. of Highways (IDOT — entrance permit) U.S. Department of Agriculture (USDA — prime farm land)

Patrick R. Netemeyer I.P.L.S. No. 2704 Expiration Date: November 30, 2017

State of Illinois County of St. Clair

This plat has been reviewed and approved by the Mapping and Platting Department.

Mapping and Platting Department

State of Illinois County of St. Clair

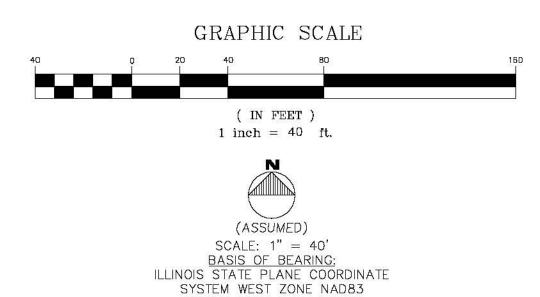
This plat has been reviewed and approved for 911 implementation.

911 Coordinator

State of Illinois County of St. Clair

This final plat was examined and approved by the City Council of the City of O'Fallon, Illinois and accepted by resolution No._____ ____dated this____

City Clerk



■ = CONCRETE MONUMENT TO BE SET ⊗ = BRASS PLUG FOUND

 $- \cdot - \cdot - \cdot - \cdot - = BUILDING SETBACKS (WIDTH AS NOTED)$ — — — — = PROPOSED UTILITY & DRAINAGE

---- = EXISTING UTILITY & DRAINAGE EASEMENT (WIDTH AS NOTED)

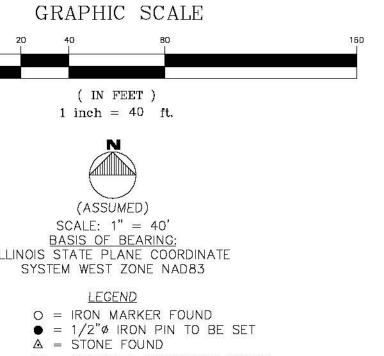
OWNER / CLIENT: LAKE ST. ELLEN, LLC **100 REGENCY CENTRE COLLINSVILLE, ILLINOIS 62234** PH: (618) 346-7878 FAX: 618-346-7877 IL Prof. Design Firm (LS/PE/SE) 184-001027 NETEMEYER ENGINEERING

SUBDIVISION INFORMATION

TOTAL GROSS AREA: 6.12 ac. PROPOSED R.O.W. 0.93 ac. RESIDENTIAL LOT 5.16 ac. **COMMON AREA** 0.03 ac.

			CURVE TA	ABLE		
CURVE	LENGTH	RADIUS	TANGENT	CHORD	CHORD BEARING	DELTA
C1	39.58	25.00	25.32	35.58	S 45°21'47" W	90°43'19"
C2	38.95	25.00	24.69	35.13	N 44'38'13" W	89"16'41"
C3	21.03	25.00	11.18	20.41	N 24°05'49" E	48"11'23"
C4	64.56	50.00	37.66	60.17	S 11°12'12" W	73'58'36"
C5	56.04	50.00	31.37	53.15	S 57'53'30" E	6412'46"
C6	51.95	50.00	28.60	49.65	N 60°14'04" E	59'32'07"
C7	68.64	50.00	40.96	63.37	N 08'51'38" W	78*39'16"
C8	21.03	25.00	11.18	20.41	S 24'05'34" E	48*11'23"
C9	39.58	25.00	25.32	35.58	S 45°21'47" W	90°43'19"

	LINE TA	3LE
LINE	LENGTH	BEARING
L1	40.00	S 89°16'34" E
L2	40.00	N 00°00'07" E
L3	1.57	S 00°00'07" W
L4	1.57	S 00°00'07" W



911 = 911 ADDRESS = 25' FRONT BUILDING SETBACK

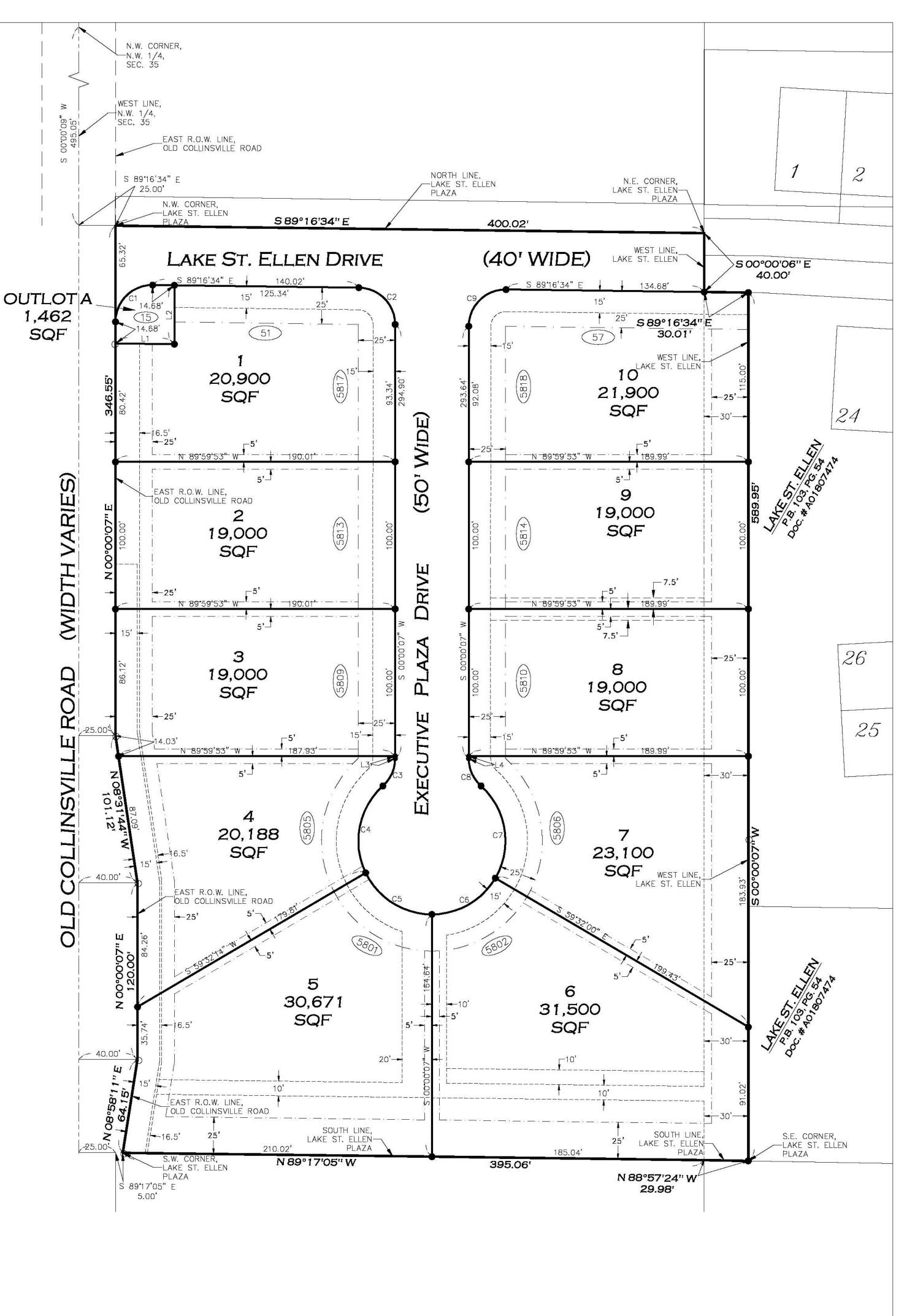
EASEMENT (WIDTH AS NOTED)

ASSOCIATES, INC. 3300 Highline Road ph: 618-228-7816 Aviston, IL 62216-1018 fax: 618-228-7900

	ř	GS.	CURVE I	ARLE	<u> </u>	
CURVE	LENGTH	RADIUS	TANGENT	CHORD	CHORD BEARING	DELTA
C1	39.58	25.00	25.32	35.58	S 45°21'47" W	90°43'19"
C2	38.95	25.00	24.69	35.13	N 44'38'13" W	89"16'41"
C3	21.03	25.00	11.18	20.41	N 24°05'49" E	48*11'23"
C4	64.56	50.00	37.66	60.17	S 11°12'12" W	73'58'36"
C5	56.04	50.00	31.37	53.15	S 57'53'30" E	64°12'46"
C6	51.95	50.00	28.60	49.65	N 60°14'04" E	59'32'07"
C7	68.64	50.00	40.96	63.37	N 08°51'38" W	78°39'16"
C8	21.03	25.00	11.18	20.41	S 24'05'34" E	48*11'23"
C9	39.58	25.00	25.32	35.58	S 45°21'47" W	90°43'19"

	LINE TAE	3LE
LINE	LENGTH	BEARING
L1	40.00	S 89°16'34" E
L2	40.00	N 00°00'07" E
L3	1.57	S 00°00'07" W
L4	1.57	S 00°00'07" W





S-LAKE-ST-ELLEN-PLAZA.DOC OSBORN-LAKE-ST-ELLEN-PLAZA-FP-1.DWG



CITY COUNCIL AGENDA ITEM

To: Mayor Graham and City Council

From: Ted Shekell, Community Development Director

Walter Denton, City Administrator

Date: April 4, 2016

Subject: Special Event Permit – Keller Farms, Inc. "Sweet Corn Stand" (MOTION)

List of committees that have reviewed: The Community Development Committee reviewed this application at its March 28, 2016 meeting and voted 4-0 to recommend it for approval.

Background:

- Applicant: Lindsey Keller for Keller Farms, Inc.
- Special Event Permit for a sweet corn stand from approximately June 15th to August 15th, 2016.
- Stand will be located at 1790 W. Highway 50 in front of the Metro-East Christian Fellowship Church as in previous years.
- Event will occur from 9:00 am to 6:00 pm daily.
- Customers will park on the designated parking area as shown on the attached site plan. No driveways will be blocked.
- Two "v-shaped" banners mounted on stakes will be placed near the front of the property as shown on the attached site plan. Dimensions are 3 ft x 8 ft. No flags or other signage is being requested or approved
- The applicant has not requested any special consideration from the City for this event.

Legal Considerations, if any: None

Budget Impact: None

Staff Review: This request is consistent with previous year approvals by the Council for Keller Farms Sweet Corn Stand. Fire and Police Departments approved the request. Therefore, staff recommends approval of the Special Event Permit as proposed.

FD	
PD	



COMMUNITY DEVELOPMENT DEPARTMENT

255 S. Lincoln Avenue, 2nd Floor O'Fallon, IL 62269 Ph: (618) 624-4500 x4

Fax: (618) 624-4534

Attach proof of notfor-profit status with application OR Provide \$50.00 application fee with application

MAR 1 4 2015

CITY OF O'FALLON

AR 14 2010	Fax	: (618) 624-4534	The state of the s
DATE PAID	APPLICATION FOR	A SPECIAL EVENT PERMI	BUILDING
Event Name: Kel	ler Farms, Inc.		ORIGINAL
Location of Event:	1790 Wesy Highwa	ay 50	RECEIVE
Name of Event Org	anization: Keller Farm	s Sweet Corn Stand	RECEIVED MAR 1 4 2016 Keller-Janssen
Name of person in 435 South B	charge of event (applicant) a	and maining address.	Keller-Janssen 72016
Phone: 618-344	1-8623	E-Mail: Lindsey@kellerfa	armsinc.com
	Person: Craig Keller		
Phone: 618-344	1-8623	_{E-Mail:} Craig@kellerfarr	nsinc.com
Beginning Date / Ti	Approx. June 1	Specificable Ending Date / Times: A	pprox. Aug 15th
location, etc; expected attend	traffic/parking plan; continge lance; etc).	activities provided; signage includin ncy plans for rain; plans for toilet fa	
ATTAC			
2. Sketch plan of s	HED		
3. Permission lette	r from property owner, if app	plicant is not the property owner.	
ATTAC	HED ONG	T APPLICABLE	
4. Proof of not-for-	profit status (so that applica	tion fee can be waived.)	
OATTAC	HED ONC	T APPLICABLE	
		led and if event is held City property n the amount of One Million Dollars	
OATTAC	HED ONC	OT APPLICABLE	
6. Damage bonds in the amount o	or cash deposit to protect C f \$300,000. PAID	ity facilities (this would be mainly fo	r out-of-town sponsors) ABLE

7. Liquor license information for beer sales (including hour (Attach release/indemnification forms and a copy of the	s of sale): Not Applicable liquor license and certificate of liquor liability)
8. List for profit vendors and sales tax numbers (to verify t provided prior to event:	nat sales tax is collected and remitted) to be
1656-7196	
9. Special consideration requests such, as City provided a Services.) Please include specific considerations re	
NONE REQUESTED	
Street Department, IDOT (for street closings, s	gnalization, and detour routes)
Parks Department Police Departr	nent Fire and EMS Department
10. Coordinate all food concessions with St. Clair County	Health Department at (618)233-7769.
PERMIT REQUIRED (please attach copy)	NOT APPLICABLE
11. American Disability Compliance	
OATTACHED ONOT APPLICABLE	
As part of the approval of this Special Event Permit, tempore permitted as provided for in the City Sign Ordinance or as Electrical inspections are required for all new exterior elect must be contacted a minimum of twenty-four (24) hours provided the contacted an electrical inspection.	otherwise approved by the City Council.
Gungsey Panssen	03/04/2016
signature of Applicant/ person in charge of event	Date of Submission
FOR OFFICE USI	E ONLY
ELIGIBLE FOR ADMINISTRATIVE APPROVAL? () YE	s VNO
ADMINISTRATIVE APPROVAL CONDITIONS:	
APPROVED BY COMMUNITY DEVELOPMENT DIRECT	OR & DATE
All other requests for "Special Events Permits" not approve shall go before the Community Development Committee a	
APPROVED: CITY COUNCIL	(DATE)

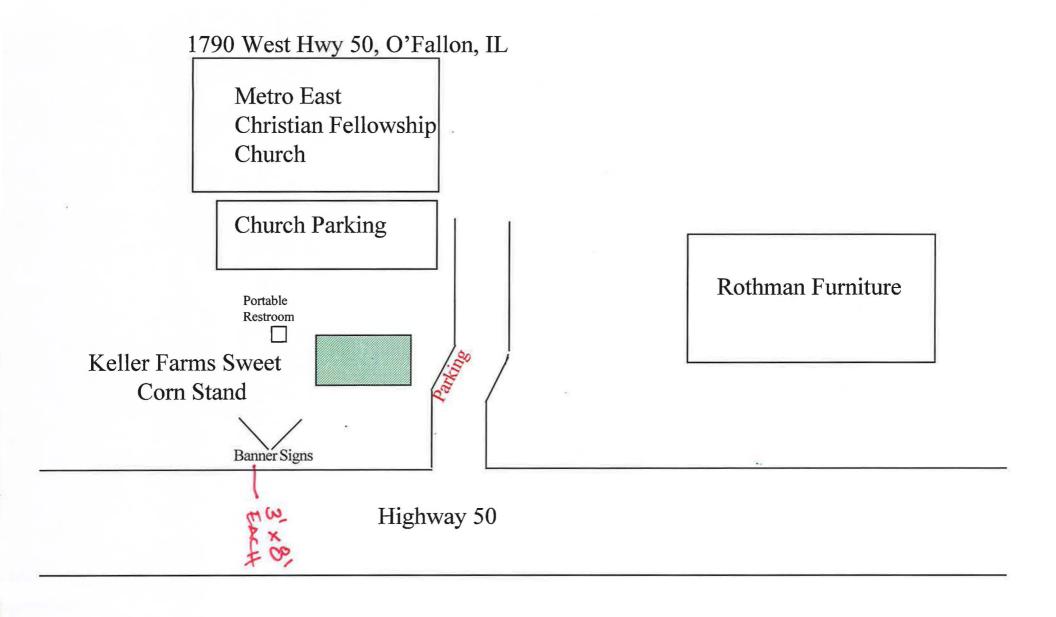
Narrative, including hours of operation.

Keller Farms sweet corn stand, at this location, is open 7 days a week from 9:00 a.m. to 6 p.m. The estimated time period would be mid to late June thru mid August. These dates are variable as always, as weather determines when the crops will be ready to harvest. The stand will sell locally grown sweet corn, tomatoes, green beans, cantaloupe, zucchini, and cucumbers.

The stand will be secured with ground anchors to prevent any fly away damage from heavy winds/storms.

Parking

The parking spot for the location is written in red on the sketch of plan site, this is a designated rocked area, and no streets will be blocked.



2016 Lease Agreement

Metro East Christian Fellowship, of O'Fallon, IL gives permission to Keller Farms, Inc. of Collinsville, IL to use the property as they have in the past at 1790 West Highway 50 for the 2016 sweet corn season.

Metro East Christian Fellowship

Date

Keller Farms, Inc.

Date



CITY COUNCIL AGENDA ITEMS

To: Mayor Graham and City Council

From: Jeff Taylor, Director of Public Works

Walter Denton, City Administrator

Date: April 4, 2016

Subject: MOTION – Communications Hub HVAC

List of committees that have reviewed: Public Works.

Background: Staff presented three quotes for the replacement of the current HVAC units. The bidders were asked to look at the location and replace the equipment in kind. The building location is next to the State Street Water Tower. The building previously was owned by AT & T. Our IT Department has equipment now housed in the building. The equipment generates a large amount of heat. Trane - \$10,750.00, Bel-O - \$10,986.00 and Langhauser - \$11,850.00. The difference between the two low bidders is \$236.00. After a brief discussion, Committee would like to use a local business.

Legal Considerations, if any: None

Budget Impact: FY16 Facilities Budget

Staff recommendation: Staff recommends approval of the proposal of two HVAC units and

installation in the amount of \$10,980.00.

MEMO

To: City Clerk, Phil Goodwin

Finance Committee: Mike Bennett, Chair

Jerry Albrecht - Vice Chairman

Ned Drolet Bob Kueker Gene McCoskey Herb Roach Matt Smallheer

From: Patricia Diess Date: March 31, 2016

Subject: Invoices for April 4, 2016

Amount: \$570,768.62

Warrant: #347

Attached, for the Finance Committee's and the City Council's approval, is the bills list for April 4, 2016 in the amount of \$568,386.27 as well as \$2,382.35 for Seasonal Park Payments and \$710.00 for Parks Refunds. If you have any questions or should need further information; please let me know.

Copy: Sandy Evans

City Council Mayor Graham

CITY OF O'FALLON

BILL LIST FOR April 4, 2016 Warrant #347

The Mayor and the City Council of the City of O'Fallon, Illinois, hereby approve the attached list of bills and authorize the Director of Finance to forward payment on the 5th of April, 2016. The Office of Finance is hereby authorized to borrow from any fund having an excess cash balance to pay the bills for any fund having a cash deficit.

ATTEST:	Gary Graham, Mayor
Philip Goodwin, City Clerk	

	А	В	С	D	E
1			AP Warrant FY 2016	,	
2	Invoice Due Date.Date mm-dd-yyyy	04/05/2016			
3					
4	Invoice Amount				
5	Vendor Name	Invoice Number	Invoice Description	Date mm-dd-yyy	Total
6	Ahle, Maria Gabriela	FY16-HS	FY2016 Healthy Spending Reimb	03/22/2016	\$75.00
7	Ahle, Maria Gabriela Total				\$75.00
8	Ahle, William T	FY16-HS	FY2016 Healthy Spending Reimb	03/14/2016	\$75.00
9	Ahle, William T Total				\$75.00
10	Aladtec Inc	12918	EMS-Annual Subscription	03/14/2016	\$1,465.00
11	Aladtec Inc Total				\$1,465.00
12	All Inclusive Rec LLC	1495	Sportspark-Planter Solid Color Black Code 120	03/18/2016	\$2,687.00
13	All Inclusive Rec LLC Total				\$2,687.00
14	Allegra Print & Imaging	4576	PD-Postcards	03/16/2016	\$126.16
15		4581	PD-Booklets Covers, Inside Pagesm Spiral Bindery	03/15/2016	\$250.56
16	Allegra Print & Imaging Total				\$376.72
17	American Legal Publishing Co	109385	Admin-2016 S-2 Folio Supplement Pgs, Less Editing	03/16/2016	\$136.70
18	American Legal Publishing Co Total				\$136.70
19	Anderson Hospital	20625	EMS-BLS Healthcare Provider Course	03/03/2016	\$60.00
20		20631	EMS-Heartsaver CPR AED Cards	03/15/2016	\$30.00
21	Anderson Hospital Total				\$90.00
22	APA-St Louis Metro Section	032516	CDD-Spring Planning Workshop/Randall, Justin	03/25/2016	\$60.00
23	APA-St Louis Metro Section Total				\$60.00
24	Aramark Uniform Services	452-0861691	PD/EMS-Mat Service	03/10/2016	\$37.20
25		452-0886869	PD/EMS-Mat Service	03/17/2016	\$37.20
26		452-0911839	PD/EMS-Mat Service	03/24/2016	\$37.20
27	Aramark Uniform Services Total				\$111.60
28	AT&T	618628691703-316	618 628-6917 330 7	03/04/2016	\$78.57
29	AT&T Total	- L 2016	I DI DI CI	02/05/2016	\$78.57
30 31	AT&T Long Distance	Feb 2016	Long Distance Phone Charges	03/06/2016	\$584.83
32	AT&T Long Distance Total	24152	Dis /Dos #119 Lottoring	03/15/2016	\$584.83
33	B C Signs	24152 24188	Pks/Rec-#118 Lettering		\$80.00
34		24188 24199	CDD-Lettering Vehicle #1533	03/13/2016	\$80.00 \$30.00
	B C Signs Total	24133	Pks/Rec-Dog Waste Signs for Community Garden	03/18/2016	\$30.00 \$190.00
36	Bank of Edwardsville, The	032116	PD-Loan 1052918849 Pmt	03/21/2016	\$2,691.43
37	Bank of Edwardsville, The Total	032110	I D LOGII 1002310043 FIIIL	03/21/2010	\$2,691.43
38	Batteries Plus Bulbs	378-307896	Strts-UPS Battery	03/11/2016	\$2,091.43
39	Batteries Plus Bulbs Total	370-307030	Sit is of a pattery	03/11/2010	\$28.46
40	Bel-O Cooling & Heating Inc	86888	PD/EMS-Coil Cleaner, Labor	03/08/2016	\$205.00
41	Dec & Cooming of Fredering Inc	86942	Sportspark-Cooler Repair, Ice Machine Maint	03/10/2016	\$1,566.00
	Bel-O Cooling & Heating Inc Total	30375	Sportspark cooler repair, the materiale maint	00/ 10/ 2010	\$1,771.00
43	Bound Tree Medical LLC	82081159	EMS-Medical Supplies	03/08/2016	\$600.52
			zino incaion ouppires	55, 55, 2510	Ç000.32

	А	В	С	D	Е
44	Bound Tree Medical LLC	82088562	EMS-Medical Supplies	03/15/2016	\$81.26
45		82091724	EMS-Medical Supplies	03/17/2016	\$348.44
46	Bound Tree Medical LLC Total				\$1,030.22
47	Bruckert, Gruenke & Long PC	5298	PD-Prepare for and Attend Tow Hearings	03/02/2016	\$240.00
48	Bruckert, Gruenke & Long PC Total				\$240.00
49	BSN Sports Collegiate Pacific	97749992	Pks/Rec-MacGregor Equalizer Soccerball, O/S Equip	03/21/2016	\$934.20
50	BSN Sports Collegiate Pacific Total				\$934.20
51	Buckeye Cleaning Center	951068	Pks/Rec-Seasonal Safety Glasses & Gloves	03/15/2016	\$384.00
52		951076	Pks/Rec-60 Gallon Trash Can Liners	03/15/2016	\$62.40
53	Buckeye Cleaning Center Total				\$446.40
54	Busters Tire Mart	39755	EMS-Tires, Mountingm Balancing, Disposal	03/18/2016	\$95.50
55	Busters Tire Mart Total				\$95.50
56	Butler Supply Co	12302330	PD-Supplies	03/03/2016	\$3.95
57		12308952	Swr-Weather Resist GFCI	03/10/2016	\$22.00
58		12314399	WWTP-Indian Springs Lift Station Repl	03/16/2016	\$436.60
59		12315785	Swr-Indian Springs Lift Station Repl	03/17/2016	\$41.17
60		12318484	Swr-Indian Springs Lift Station Repl Supplies	03/21/2016	\$728.79
61		12319845	Swr-Indian Springs Lift Station Repl Supplies	03/22/2016	\$105.75
62		12321213	Swr-Indian Springs Lift Station Repl Supplies	03/23/2016	\$4.66
63		12322539	Swr-Indian Springs Lift Station Repl Refund	03/24/2016	-\$104.49
64		12324885	FD-Lights	03/28/2016	\$102.64
65	Butler Supply Co Total				\$1,341.07
66	Casper Stolle Quarry	998173	Strts-Rock	03/10/2016	\$142.65
67		998221	Strts-Rock	03/11/2016	\$600.90
68		998319	Strts-Rock	03/15/2016	\$357.13
69	Casper Stolle Quarry Total				\$1,100.68
70	Cavins, James	FY16-HS	FY2016 Healthy Spending Reimb	11/30/2015	\$75.00
71	Cavins, James Total				\$75.00
72	CDW Government Inc	CGR8713	IT-Azure Prepay for Network Storage	03/02/2016	\$309.08
73	CDW Government Inc Total				\$309.08
74	Cee Kay Supply Inc	1405653	Strts-ARCD25-100; Argon 75% CO2 25%, Size 100	02/29/2016	\$14.09
75	Cee Kay Supply Inc Total				\$14.09
76	Challenger Sports Teamwear LLC	731450297	Pks/Rec-O&S Soccer Uniforms	03/23/2016	\$5,613.05
77	Challenger Sports Teamwear LLC Total				\$5,613.05
78	Charter Communications	104221-032316	FD-Monthly TV Servuce	03/23/2016	\$60.53
79		108719-031416	EconDev-TV Service	03/14/2016	\$14.76
80		11158-030716	IT-Phone & Network, Sewer TV Svcs	03/07/2016	\$4,435.81
81		24452-031816	PD/EMS-Monthly TV Service	03/18/2016	\$131.00
82		322138-030816	IT-Analog Phone Lines at IT Bldg	03/08/2016	\$59.98
83		48974-032116	FD/EMS-Monthly TV Service	03/21/2016	\$59.06
84	Charter Communications Total				\$4,761.14
85	Choice1 Health Care Services LLC	4924	EMS-Test Strips, Microdot Xtra	02/29/2016	\$149.70
86	Choice1 Health Care Services LLC Total				\$149.70

87 Cintas Corporation 731444171 Fire Station 4 - Mat Service 88 731447274 Fire Station 4 - Mat Service 89 731450297 Fire Station #4, Mat Service 90 Cintas Corporation Total City of KCMO - Aviation 033016 Admin-IPMA-HR Conference 92 City of KCMO - Aviation Total Admin-IPMA-HR Conference	03/09/2016 03/16/2016 03/23/2016 03/30/2016 03/07/2016 03/08/2016 03/08/2016	\$59.17 \$59.17 \$59.17 \$177.51 \$295.00 \$295.00 \$467.84
89 731450297 Fire Station #4, Mat Service 90 Cintas Corporation Total 91 City of KCMO - Aviation 033016 Admin-IPMA-HR Conference 92 City of KCMO - Aviation Total	03/23/2016 03/30/2016 03/07/2016 03/08/2016	\$59.17 \$177.51 \$295.00 \$295.00
90 Cintas Corporation Total 91 City of KCMO - Aviation 033016 Admin-IPMA-HR Conference 92 City of KCMO - Aviation Total	03/30/2016 03/07/2016 03/08/2016	\$177.51 \$295.00 \$295.00
91 City of KCMO - Aviation 033016 Admin-IPMA-HR Conference 92 City of KCMO - Aviation Total	03/07/2016 03/08/2016	\$295.00 \$295.00
92 City of KCMO - Aviation Total	03/07/2016 03/08/2016	\$295.00
	03/08/2016	
	03/08/2016	\$467.84
93 Cletes Auto Repair 85444 PD-Svc on 2008 Tahoe, Unit 57		
94 85458 PD-Svc on 2011 Crown Vic, Unit 62	02/09/2016	\$52.28
95 85478 PD-Svc on 2014 Explorer, Unit 25	03/06/2010	\$52.28
96 85619 PD-Svc on 2007 Explorer, Unit 53	03/18/2016	\$104.55
97 Cletes Auto Repair Total		\$676.95
98 Code Enf Officials of So IL 032216 CDD-IPMC Fundamentals Training	03/22/2016	\$75.00
99 Code Enf Officials of So IL Total		\$75.00
100 Comm Squad 1167 Lib-Installed Outlet Covers, TV and 2 Cameras	03/22/2016	\$887.45
101 Comm Squad Total		\$887.45
102 Commercial Door & Hardware 508573 CityHall-Door Opener on Employee Door	03/10/2016	\$298.00
103 Commercial Door & Hardware Total		\$298.00
104 Commercial Lawn Irrig Inc 38842 FD/EMS-2016 Start Up & Winterization	03/22/2016	\$190.00
105 Commercial Lawn Irrig Inc Total		\$190.00
106 Communication Revolving Fund T1629430 PD-Communication Charges	03/14/2016	\$1,483.32
107 Communication Revolving Fund Total		\$1,483.32
108 Custom Screen Printing Inc 30318 Pks/Rec-5k Run Shirts	03/17/2016	\$1,378.50
109 Pks/Rec-Mighty Ball Soccer Uniforms	03/17/2016	\$1,488.80
110 Custom Screen Printing Inc Total		\$2,867.30
111 Datamax Office Systems 1132851 Contract GNG13145-01	03/28/2016	\$58.58
112 1133510 Contract CN912-02	03/29/2016	\$18.86
113 Datamax Office Systems Total		\$77.44
114 Datamax STL Leasing L305803070 Lease 3-05803	03/25/2016	\$343.78
115 L305821069 Lease 3-05821	03/25/2016	\$315.62
116 L306061049 Lease 3-06061	03/25/2016	\$109.40
117 L306136044 Lease 3-06136	03/25/2016	\$387.99
118 L306185040 Lease 3-06185	03/25/2016	\$3,112.53
119 L306498015 Lease 3-06498	03/25/2016	\$181.65
120 Datamax STL Leasing Total		\$4,450.97
121 Dave Schmidt Truck Svc P43838 Strts-A Stud, Nut	03/23/2016	\$1.25
122 T80904 EMS-Svc on 2013 Int'l, Unit 4300	03/09/2016	\$1,675.00
123 Dave Schmidt Truck Svc Total		\$1,676.25
124 Display Sales INV-005723 Strts-White Fiberglass Pole, Wood Ball Top, Never Furl, Flags	03/10/2016	\$1,309.50
125 Display Sales Total		\$1,309.50
126 Drury Development Corporation Feb 2016 February 2016 Rebate Agreement	03/29/2016	\$3,301.58
127 Drury Development Corporation Total		\$3,301.58
128 Dutch Hollow Janitor 197308 WWTP-Paper Towels	03/11/2016	\$36.01
129 197570 EMS-Paper Towels, Foam Cups, Paper Plates	03/14/2016	\$161.69

	А	В	С	D	Е
130	Dutch Hollow Janitor	197594	PD-Liners, Toilet Tissue, Paper Towels	03/14/2016	\$314.56
131		197596	FD-Trash Can Liners	03/14/2016	\$23.29
132		197629	FD-Can Liners	03/21/2016	\$15.22
133		197857	CityHall-Bath Tissue, Air Freshners	03/24/2016	\$22.43
	Dutch Hollow Janitor Total				\$573.20
135	Emblem Authority, The	20168	PD-Uniforms	11/24/2015	\$312.00
136	Emblem Authority, The Total				\$312.00
137	ERB Equipment/Mitchell	158696	Strts-Cap Screw, Washers, Lever, Switch Kit, Elec Repair Kit	12/08/2015	\$1,026.52
	ERB Equipment/Mitchell Total				\$1,026.52
139	Express Medical Care LLC	3824	EMS-Physical/Verner, Justin	02/01/2016	\$226.00
140		4089	FD-Physical/Dunlap, Thomas	03/25/2016	\$171.00
	Express Medical Care LLC Total				\$397.00
142	Fair, Maryanne	030816	Tuition Reimb	03/08/2016	\$1,438.10
	Fair, Maryanne Total				\$1,438.10
144	Fastenal Company	ILBEL71787	PW-Tape Measure, Gloves	03/17/2016	\$105.46
145	Fastenal Company Total				\$105.46
146	Feldhake, Patrick Charles	032716	Travel Reimb Request/Effective Supervision Course	03/27/2016	\$67.81
147	Feldhake, Patrick Charles Total				\$67.81
148	Fire Apparatus & Supply Team	16-104	FD-Step Well and Utility #906 Clear	03/23/2016	\$39.80
149		16-105	FD-Air Bleeder Valve, Shipping	03/23/2016	\$199.92
150		16-120	FD-16" Mini Pro Bar Officer Tool, Unit 4320	03/23/2016	\$84.00
151	Fire Apparatus & Supply Team Total				\$323.72
152	Fire Appliance	58970	Fac-Fire Extinguisher Service	03/04/2016	\$22.00
153		58977	Fac-Fire Extinguisher Service	03/03/2016	\$130.75
154		59061	PD-Fire Extinguisher Svcs	03/11/2016	\$91.00
	Fire Appliance Total				\$243.75
156	Foster, Michelle	031816	Travel Reimb Request/MABAS Conference	03/18/2016	\$47.58
157		031816B	Travel Reimb Request/Training Class	03/18/2016	\$14.68
	Foster, Michelle Total				\$62.26
159	France Mechanical Corp	12727	PD/EMS-RTU #6 Adjusted Set Points for Space Temp	03/23/2016	\$190.00
160	France Mechanical Corp Total	C2C0=240,000		02/02/2016	\$190.00
161	Frost Electric Supply Co	S3605319.002	Lib-Panduit, Patch Cords	03/02/2016	\$38.26
162		S3610806.001	Swr-Modular Plug, Patch Cord	02/26/2016	\$38.91
163	Funct Floring Committee Co. Total	S3610806.002	Swr-Crimp Tool, Box Cutter	02/29/2016	\$101.34
164 165	Frost Electric Supply Co Total	16 202 Pol	DD Intergovernmental Agreement	02/16/2016	\$178.51
166	Funk, Dale M	16-203 Bal	PD-Intergovernmental Agreement	02/16/2016	\$228.00
167		16-205 Bal	Pks/Rec-GameOn Sports, Consulting Agreement	03/23/2016	\$187.50
168		16-208 Bal	Conference Center, Rd Maint Agreement	03/22/2016	\$397.50
		16-218	Admin-Reliance Bank Issue	03/18/2016	\$487.50
169		16-220	Downtown TIF	03/23/2016	\$1,077.50
170	Front, Dala M Tatal	16-222	Strts-Intergovernmental Agreement, School Dist 90	03/23/2016	\$214.50
	Funk, Dale M Total	ICE107	Dia/Das Dairah/Caudas Club Cumplias	02/10/2016	\$2,592.50
172	Garnto, Sterling	J65187	Pks/Rec-Reimb/Garden Club Supplies	03/10/2016	\$220.88

	А	В	С	D	Е
173	Garnto, Sterling Total			•	\$220.88
174	Gempler's	SI02302876	Sportspark-Boots	03/07/2016	\$93.60
175		SI02304082	Pks/Rec-Shipping Saver	03/07/2016	\$59.00
176		SI02346516	Sportspark-Bollards, Safety Glasses, Mole Chemicals	03/21/2016	\$554.84
177	Gempler's Total				\$707.44
178	Gifts for Individuals LLC	22977AS	CDD-Bronze Plaque w/Logo	03/18/2016	\$168.50
179	Gifts for Individuals LLC Total				\$168.50
180	Gonzalez Office Products	200324436-1	FD-Lettering Tape	03/01/2016	\$98.94
181		200331156-1	PD/EMS-Office Supplies	03/15/2016	\$89.15
182		200331503-1	WWTP-Office Supplies	03/15/2016	\$67.55
183		200333031-1	Admin-Name Badges	03/17/2016	\$2.83
184		200334476-1	PD-Office Supplies	03/22/2016	\$236.94
185		200334612-1	Admin-Parchment Certificates, Fine Business Paper	03/22/2016	\$40.00
186	Gonzalez Office Products Total				\$535.41
187	Goodall Truck Testing	399	Strts-Safety Inspection, Unit #4	03/14/2016	\$33.00
188		401	Strts-Safety Inspection, Unit #13	03/14/2016	\$33.00
189		402	Strts-Safety Inspection, Unit #40	03/14/2016	\$33.00
190		405	Strts-Safety Inspection, Unit #24	03/14/2016	\$49.00
191		406	Strts-Safety Inspection, Unit #27	03/14/2016	\$33.00
192		408	Strts-Safety Inspection, Unit #27	03/14/2016	\$33.00
193		411	Strts-Safety Inspection, Unit #26	03/14/2016	\$49.00
194		414	Strts-Safety Inspection, Unit #72	03/14/2016	\$49.00
195		415	Strts-Safety Inspection, Unit #41	03/14/2016	\$33.00
196		417	Strts-Truck Inspection, Unit #28	03/14/2016	\$33.00
197		419	Strts-Safety Inspection, Unit #23	03/15/2016	\$49.00
198		420	Strts-Safety Inspection, Unit #18	03/15/2016	\$33.00
	Goodall Truck Testing Total				\$460.00
200	Graham, Gary	032516	MILEAGE REIMBURSEMENT	03/25/2016	\$64.04
201	Graham, Gary Total				\$64.04
202	Grand Rental Station	63463	Strts-5600 Watt Generator #3	03/08/2016	\$55.00
203		63770	Strts-Walkbehind Saw, Wrenches for Saw, Diamond Blade	03/17/2016	\$164.00
	Grand Rental Station Total				\$219.00
205	Green Machine Lawn & Landscaping, The	032816-#3A	Pks/Rec-Municipal Mowing	03/28/2016	\$220.00
206		032816-#3B	Pks/Rec-Municipal Mowing	03/28/2016	\$761.00
	Green Machine Lawn & Landscaping, The To		D : 1 /C D C	02/07/22:5	\$981.00
208	Green, Rockie	0108-020716	Reimb/Cell Phone Charges	02/07/2016	\$30.00
209	Green, Rockie Total	0444 024045	Delively (Call Dhama Chausan	02/40/2246	\$30.00
210	Gregory, Sarah	0111-021016	Reimb/Cell Phone Charges	02/10/2016	\$45.00
211		0211-031016	Reimb/Cell Phone Charges	03/10/2016	\$45.00
212		1211-011016	Reimb/Cell Phone Charges	01/10/2016	\$45.00
	Gregory, Sarah Total	0044705	MONTO Marchale Consultan	02/45/2046	\$135.00
214	Hach Company	9841785	WWTP,Wtr-Lab Supplies	03/15/2016	\$1,735.12
215	Hach Company Total				\$1,735.12

	А	В	С	D	Е
216	Harper, James	100008403	Reimb/Bee Keeping Supplies	03/19/2016	\$446.36
217	Harper, James Total				\$446.36
218	Hayden, Sandra L	6212	Pks/Rec-Adult Volleyball (9 Teams @ \$100.00 ea)	03/29/2016	\$900.00
219	Hayden, Sandra L Total				\$900.00
220	Heartland Soccer Assoc	032916	Pks/Rec-Midwest Mother's Day Classic	03/29/2016	\$625.00
221	Heartland Soccer Assoc Total				\$625.00
222	Heros in Style	147244	PD-Uniforms/Baum, S	03/02/2016	\$80.88
223		147267	EMS-Uniforms/NcClain, T	03/03/2016	\$55.49
224		147403	EMS-Twill Pants/Verner, J	03/05/2016	\$155.97
225		147511	FD-Uniforms/OFD	03/09/2016	\$73.55
226		147639	PD-Uniforms/Davis, T	03/24/2016	\$52.25
227		148076	FD-Uniforms/OFD	03/29/2016	\$127.45
228	Heros in Style Total				\$545.59
229	Hilton Garden Inn	Feb 2016 F&B	February 2016 Rebate Agreement	03/29/2016	\$668.95
230		Feb 2016 H/M	February 2016 Rebate Agreement	03/29/2016	\$2,847.46
231	Hilton Garden Inn Total				\$3,516.41
232	Hughes Customat Inc	62697	Wtr,Strts-Mat Service	03/22/2016	\$44.61
233		62698	IT-Mat Service	03/22/2016	\$16.16
234	Hughes Customat Inc Total				\$60.77
235	IL American Water Co	0211-031016	Monthly Water Charges	03/11/2016	\$318,032.23
236		0212-031116	FD/EMS-Monthly Utilities	03/14/2016	\$326.61
237	IL American Water Co Total				\$318,358.84
238	IL EPA	031516-#15	Wtr-Drinking Water Project/French Village Booster Pump Station	03/15/2016	\$30,385.38
239	IL EPA Total				\$30,385.38
240	John Deere Financial	1863113	Swr-Camo Boot	12/22/2015	\$59.99
241		1889998	Strts-Male Adapter Hose Shank, Female Coupler	03/03/2016	\$25.77
242	John Deere Financial Total				\$85.76
243	John Floyd Services	032916-Dwnpmt	Pks/Rec-Downpayment for Office Remodel Job	03/29/2016	\$4,125.00
244	John Floyd Services Total				\$4,125.00
245	Johnson, Heather	6208, 6210	Pks/Rec-Jump Fit	03/28/2016	\$537.60
246	Johnson, Heather Total				\$537.60
247	Jones, Crystal	032916	Pks/Rec-Reimb/Garden Club Supplies	03/29/2016	\$89.89
248	Jones, Crystal Total				\$89.89
249	Kenneth Lee James Assoc Inc	91227919	Admin-Flags	03/23/2016	\$895.00
250	Kenneth Lee James Assoc Inc Total				\$895.00
251	Lambaria, Sarah	032816	Pks/Rec-Garden Club Speakers Program	03/28/2016	\$50.00
252	Lambaria, Sarah Total				\$50.00
253	Landscape Structures Inc	INV-027319	Sportspark-4 X Shawnee Shelters	03/10/2016	\$25,268.00
254	Landscape Structures Inc Total				\$25,268.00
255	Leon Uniform Company Inc	371521	FD-Custom Order Badges	03/24/2016	\$1,368.00
256	Leon Uniform Company Inc Total				\$1,368.00
257	Lexipol LLC	16227	EMS-Fire Policy Manual Subscription	03/01/2016	\$3,025.00
258	Lexipol LLC Total				\$3,025.00

	А	В	С	D	E
259	Lickenbrock & Sons Inc	43724	Strts-Oak Street Grate	03/15/2016	\$86.41
260		43731	Pks/Rec-Radnor Grind Wheel, Brush	03/16/2016	\$52.05
261	Lickenbrock & Sons Inc Total				\$138.46
262	Litteken, Grant	FY16-HS	FY2016 Healthy Spending Reimb	03/28/2016	\$75.00
263	Litteken, Grant Total				\$75.00
264	M O W Printing Inc	72275	Upstairs-Stamp	03/17/2016	\$26.25
265	M O W Printing Inc Total				\$26.25
266	MABAS Division 32	D-16-063	FD-Dispatcher Training Summit/Clemons, Ebony	03/18/2016	\$250.00
267		D-16-064	FD-Dispatcher Training Summit/Foster, Michelle	03/18/2016	\$250.00
268	MABAS Division 32 Total				\$500.00
269	MAC Electric Inc	3798	PD/EMS-Replace Ballasts and Lamps in Community Room	03/04/2016	\$1,753.08
270	MAC Electric Inc Total				\$1,753.08
271	Maclair Asphalt Sales LLC	382	MFT-Cold Mix, EZ Street	03/21/2016	\$641.14
272		417	MFT-EZ Street	03/28/2016	\$1,661.10
	Maclair Asphalt Sales LLC Total				\$2,302.24
274	ManagerPlus Solutions LLC	6186249589528201	PD-Software Agreement	03/18/2016	\$691.00
275	ManagerPlus Solutions LLC Total				\$691.00
276	Martin Fence LLC	1004	SportsparkBlue Quad Backstop Fence Repairs, Fields 1-4	03/18/2016	\$3,400.00
277	Martin Fence LLC Total				\$3,400.00
278	Martin, Lauren N	6207	Pks/Rec-Youth Volleyball Skills and Drills	03/29/2016	\$760.00
279	Martin, Lauren N Total				\$760.00
280	Massey, Melissa L	6207	Pks/Rec-Youth Volleyball Skills and Drills	03/29/2016	\$760.00
281	Massey, Melissa L Total				\$760.00
282	Maxson Services	7788	PD/EMS-Augered and Repaired Urinal	02/22/2016	\$226.03
283		9259	PD/EMS-Clean Out Sink Drain	03/15/2016	\$140.00
	Maxson Services Total				\$366.03
285	Memorial Hospital	EMS-334	EMS-February Medical Supplies	03/03/2016	\$224.88
286	Memorial Hospital Total				\$224.88
287	Menard Inc	97069	PW-Opn Rel Fibr G, Marking White	03/18/2016	\$73.48
288		97652	FD-Expanded, Foam Adhesive	03/25/2016	\$883.56
289		97716	FD-Light Bulbs	03/26/2016	\$58.95
	Menard Inc Total				\$1,015.99
291	Mensen, Erik	031816	Travel Reimb Request/Training	03/18/2016	\$18.07
292	Mensen, Erik Total				\$18.07
293	Meurer Brothers Inc	71890	Strts-Removal of 2 Sugar Maples, Grind Out Stumps	03/23/2016	\$2,900.00
294	Meurer Brothers Inc Total				\$2,900.00
295	Midwest Municipal Supply	150705	Wtr-ADS Dual Wall Pipe	03/16/2016	\$595.80
296		150706	Strts-Dual Wall Pipes, Gallon Pipe Lube	03/16/2016	\$1,022.00
297	Midwest Municipal Supply Total				\$1,617.80
298	Midwest Vac Products LLC	1867	Swr-Chain Plate Pins, Shipping	03/11/2016	\$26.70
299		1878	Swr-Lumberjack 300 Series Rebuild Kit, Cutting Chain, Bearings	03/18/2016	\$987.00
300		1879	Swr-Tiger Tails	03/18/2016	\$92.00
301	Midwest Vac Products LLC Total				\$1,105.70

	А	В	С	D	E
302	Missouri Petroleum Products Co LLC	36666	MFT-Fuel	03/14/2016	\$1,259.65
303		36694	MFT-Fuel	03/16/2016	\$664.54
304		36716	MFT-Fuel	03/23/2016	\$1,990.64
305	Missouri Petroleum Products Co LLC Total				\$3,914.83
306	Municipal Emergency Svcs	IN1005412	EMS-Black Padded Rip Cord H-Back Suspenders	02/26/2016	\$68.32
307	Municipal Emergency Svcs Total				\$68.32
308	MVI Inc	6000036	Wtr,WWTP-Contracted Services	03/16/2016	\$1,950.00
309		6000222	Wtr,WWTP-Contracted Services	03/21/2016	\$2,470.00
	MVI Inc Total				\$4,420.00
311	New System Carpet & Building	R019926	EMS-Vac Motor, Rear Caster, Front/Rear Squeegee Blade, Battery	03/07/2016	\$1,212.42
312	New System Carpet & Building Total				\$1,212.42
313	Newbold Toyota/BMW	031816	SALES TAX REBATE	03/18/2016	\$626.35
314	Newbold Toyota/BMW Total				\$626.35
315	O'Fallon Fire Dept	9023	FD-Kitchen Supplies, Cleaning Supplies	03/18/2016	\$255.31
	O'Fallon Fire Dept Total				\$255.31
317	O'Reilly Auto Parts	1151-155643	PD-Wiper Blades	03/11/2016	\$49.98
318		1151-143651	EMS-Blue Def	01/03/2016	\$59.96
319		1151-155434	PD-Wiper Blades	03/09/2016	\$29.98
320		1151-155435	PD-Wiper Blades Credit	03/09/2016	-\$5.94
321		1151-155648	PD-Wiper Blades Credit	03/11/2016	-\$19.60
322		1151-155720	PD-Plastic Cleaner	03/11/2016	\$8.99
323		1151-155951	PD-Wiper Blades	03/12/2016	\$14.06
324		1151-156233	Brake Fluid	03/14/2016	\$10.98
325		1151-156660	PD-Wiper Blades	03/16/2016	\$15.98
326		1151-156986	Strts-Torq Wrench	03/18/2016	\$19.99
327		1151-156988	PD-Lamp	03/18/2016	\$8.99
328		1151-157190	PD-Wiper Blades	03/18/2016	\$26.41
329		1151-158058	EMS-Protectant, Tire Shine	03/24/2016	\$32.16
330		1151-158723	FD-Funnel, TechWax, Compound	03/28/2016	\$32.77
	O'Reilly Auto Parts Total				\$284.71
332	Paragon Micro Inc	667328	IT-Office Supplies	03/10/2016	\$4.99
	Paragon Micro Inc Total				\$4.99
334	Personnel Evaluation Inc	17679	PD-JV Pep Billing	02/29/2016	\$20.00
335	Personnel Evaluation Inc Total			221 100	\$20.00
336	Petty Cash	031716-Brueggema	PD-SIPCA Luncheon/Brueggeman, Kirk	03/17/2016	\$30.00
337		031716-McDonald	PD-Soda for Interviews	03/17/2016	\$4.75
338		032816-McDonald	PD-Drinks for Chief-for-a-Day	03/28/2016	\$3.00
339		032916	CC-Certified Mail, Decorations (Clk Seminar), Registration	03/29/2016	\$102.79
	Petty Cash Total				\$140.54
341	Pioneer Manufacturing Co Inc	INV588479	Pks/Rec-Field Painter Parts	03/21/2016	\$235.90
	Pioneer Manufacturing Co Inc Total			00/22/22	\$235.90
343	Pitney Bowes Inc	5502924709	Upstairs-Ink Pad Repl Kit	03/09/2016	\$22.99
344	Pitney Bowes Inc Total				\$22.99

	А	В	С	D	Е
345	Pitney Bowes Purchase Power	031716A	Wtr/Swr-B/C Bill Mailing	03/17/2016	\$1,854.69
346		031716B	Wtr/Swr-B/C Bill Mailing	03/17/2016	\$1,006.63
347		032516	Wtr/Swr-AD Penalty Mailing	03/25/2016	\$759.57
348	Pitney Bowes Purchase Power Total				\$3,620.89
349	Powell, Brian	FY16-HS	FY2016 Healthy Spending Reimb	03/18/2016	\$75.00
	Powell, Brian Total				\$75.00
351	Prestige Commercial Services Inc	2987	PD/EMS-March Cleaning Fee	03/05/2016	\$4,090.00
352	Prestige Commercial Services Inc Total				\$4,090.00
353	Quill	4183439	Pks/Rec-Office Chairs	03/16/2016	\$329.98
354	Quill Total				\$329.98
355	Quitmeyer, Susan	FY16-HS	FY2016 Healthy Spending Reimb	03/18/2016	\$75.00
	Quitmeyer, Susan Total				\$75.00
357	R P Lumber Co Inc	1603-042230	Sportspark-Park Backstops	03/14/2016	\$25.60
358		1603-064116	Strts-Plywood	03/18/2016	\$37.98
359		1603-087439	Strts-Indian Springs Lift Station Repl	03/24/2016	\$27.72
360	R P Lumber Co Inc Total		0	00/01/0010	\$91.30
361	Red-E-Mix LLC	770771	Strts-4000 PSI O/S Flatwork, Winter Svc, Sm Load Chg	03/01/2016	\$329.00
362 363		770953	Strts-Professional Svc	03/07/2016	\$320.00
	D 1530 HOT 1	771213	WWTP-Indian Springs Lift Station Repl	03/16/2016	\$346.50
364 365	Red-E-Mix LLC Total	INIV (00 474 47	DD Commutes Comities	02/45/2046	\$995.50
366	Rejis Commission	INV0047117	PD-Computer Services	03/15/2016	\$222.34
367	Rejis Commission Total	024046 #40	NATT Navie Celeseffer Fatelle Karrens aven 9 Hinsheliffe	02/10/2016	\$222.34
368	Rhutasel and Associates	021016-#10 021016-#11	MFT-Marie Schaeffer, Estelle Kampmeyer & Hinchcliffe MFT-Illini Bike Trail to Frank Scott Parkway	02/10/2016	\$759.42 \$3,059.08
369		11847	MFT-Milburn School Rd Phase 3/4	02/10/2016 02/16/2016	\$5,059.08
370		11888	MFT-Venita Dr Const Staking/Observation	02/15/2016	\$2,042.00
371		11928	MFT-Milburn School Rd Phase III Revised Plans	02/13/2016	\$2,042.00
372		12244	MFT-Milburn School Rd, Sidewalk/Pedestrian Bridge	01/08/2016	\$671.25
373		12253	MFT-Milburn School Rd Phase III Revised Plans	01/08/2010	\$6,442.50
374		12254	MFT-Milburn School Rd, Phase 3/4	01/12/2016	\$7,701.00
375		12284	MFT-Venita Dr Const Staking/Observation	02/29/2016	\$5,882.75
376		12339	Strts-Simmons Rd Phase III	03/09/2016	\$3,882.73
-	Rhutasel and Associates Total	14999	od & Smirrotto Na i nasc in	03/03/2010	\$30,388.00
378	Ronnoco Coffee LLC	1001536626	PD/EMS-Coffee	03/11/2016	\$178.89
	Ronnoco Coffee LLC Total	1001330020	1 Dy Lind Conce	00, 11, 2010	\$178.89
380	Safety-Kleen Systems Inc	69508059	Strts-Solvent	03/09/2016	\$480.00
381	Safety-Kleen Systems Inc Total			,,	\$480.00
382	Sams Club	2894	Lib-Children's Book Club Refreshments	02/28/2016	\$19.96
383		303B	Pks/Rec-Dehum	03/05/2016	\$399.96
384		304B	Upstairs-Plates, Supplies	03/05/2016	\$23.32
385		3139B	Vending Machine Supplies	03/18/2016	\$45.88
386		3419	LIB-SUPPLIES	03/18/2016	\$106.58
387		3972	Lib-TV Mount	03/01/2016	\$59.98

	А	В	С	D	Е
388	Sams Club	4461	IT-Water	03/11/2016	\$33.81
389		70047	Breakroom Sugar/Creamer	03/01/2016	\$19.25
390		7048	EMS-Detergent, Splenda, Bounce, Clorox	03/01/2016	\$66.89
391		9272B	Lib-Program Supplies	02/22/2016	\$151.68
392		9361B	WWTP-Batteries	02/24/2016	\$17.98
393		9421	Swr-Cups	03/16/2016	\$8.88
394		9737	Vending Machine Supplies	02/27/2016	\$85.81
395		9738	Swr-Kleenex	02/27/2016	\$14.98
396		999999-031716	Membership Fee's	03/17/2016	\$270.00
397	Sams Club Total				\$1,324.96
398	Sandy's Back Porch Garden Center Inc	031216	Pks/Rec-Pansies, Potted Tulip	03/12/2016	\$131.72
399	Sandy's Back Porch Garden Center Inc Total				\$131.72
400	Shewmaker, Frank	FY16-HS	FY2016 Healthy Spending Reimb	02/26/2016	\$75.00
	Shewmaker, Frank Total				\$75.00
402	Shewmaker, Rob	FY16-HS	FY2016 Healthy Spending Reimb	03/02/2016	\$75.00
403	Shewmaker, Rob Total				\$75.00
404	Short, Jessica	FY16-HS	FY2016 Healthy Spending Reimb	03/08/2016	\$75.00
405	Short, Jessica Total				\$75.00
406	Simons Auto Repair Inc	87211	Sportspark-Svc on 2005 Chevrolet, #107	03/22/2016	\$670.66
407	Simons Auto Repair Inc Total				\$670.66
408	Spectra Graphics Inc	28490	Pks/Rec,Sportspark-Orange Short Sleeve Tee's	01/22/2016	\$525.00
409		28693	PD-Ladies Polo, Men's Polo	03/08/2016	\$62.85
410		28747	Pks/Rec-Perm Uniforms	03/11/2016	\$185.60
411		28755	PW-Big Accessories Reflective Safety Caps	03/14/2016	\$246.00
412		28756	PD-Embroidery Names	03/14/2016	\$15.00
413	Spectra Graphics Inc Total				\$1,034.45
414	St Clair Service Co	11064	PD/EMS-Diesel Fuel	03/09/2016	\$149.38
415		11170	PW-Diesel Fuel	03/23/2016	\$1,236.90
416	St Clair Service Co Total				\$1,386.28
417	St Clare Athletic Association	032416	Admin-Hole Sponsor	03/24/2016	\$100.00
	St Clare Athletic Association Total				\$100.00
419	St Louis Youth Lacrosse Assn	031716	Pks/Rec-Team Fee's	03/17/2016	\$4,800.00
	St Louis Youth Lacrosse Assn Total				\$4,800.00
421	Standard Insurance Co, The	031716	FD-Insurance Premiums	03/17/2016	\$332.95
	Standard Insurance Co, The Total				\$332.95
423	Statewide Tire of St Louis	100079927	EMS-Tires	03/09/2016	\$1,676.40
	Statewide Tire of St Louis Total				\$1,676.40
425	Stevenson, Anne	0119-021816	Reimb/Cell Phone Charges	03/18/2016	\$30.00
	Stevenson, Anne Total				\$30.00
427	Taser International	SI1432186	PD-Blackhawk Holster	03/16/2016	\$178.29
428	Taser International Total				\$178.29
429	Teklab Inc	183955	WWTP-Pet Dairy Weekly	03/21/2016	\$613.24
430		184137	WWTP-Pet Dairy Weekly	03/28/2016	\$613.23

	А	В	С	D	Е
431	Teklab Inc Total			•	\$1,226.47
432	Thomas Scientific Inc	875483	WWTP-Nalgene Wm Nat	03/16/2016	\$530.40
433	Thomas Scientific Inc Total				\$530.40
434	Thouvenot, Wade & Moerchen Inc	54627	MFT-Seven Hills Rd Sidewalk Project Report & Const Plans	01/31/2016	\$4,474.84
435		54672	MFT-Porter Rd Const Plans	01/31/2016	\$1,771.25
436		54777	MFT-Porter Rd Const Plans	02/29/2016	\$1,573.50
437		54783	MFT-Seven Hills Rd Sidewalk Project Report & Const Plans	02/29/2016	\$2,413.81
438	Thouvenot, Wade & Moerchen Inc Total				\$10,233.40
439	TJ's Pizza Co	93345	Pks/Rec-Pizza's	03/10/2016	\$1,468.20
440		93346	Pks/Rec-Pizza's	03/10/2016	\$1,486.95
441	TJ's Pizza Co Total				\$2,955.15
442	Toolen's Running Start	2016 OFP&R Fools	Pks/Rec-Timekeeping for Fools Run at Midnight	04/01/2016	\$400.00
443	Toolen's Running Start Total				\$400.00
444	Townsend, Keith	FY16-HS	FY2016 Healthy Spending Reimb	03/25/2016	\$70.91
445	Townsend, Keith Total				\$70.91
446	Trane US Inc	36331057	CityHall-Computer Room Unit	03/08/2016	\$986.60
447	Trane US Inc Total				\$986.60
448	Transact Technologies Inc	1256998	Wtr/Swr-Adding Machine Paper	03/16/2016	\$72.85
449	Transact Technologies Inc Total				\$72.85
450	TrueLine Communications	10764	PD-Whelen ION Surface Mount LED, Repl Mirror Lights	10/12/2015	\$405.00
451	TrueLine Communications Total				\$405.00
452	Tyco Global Financial Solutions	4972-Interest	Interest-Fire Alarm & Intrusion System	03/15/2016	\$301.67
453		4972-PMA	PMA-Fire Alarm & Intrusion System	03/15/2016	\$1,528.08
454		4972-Principal	Principal-Fire Alarm & Intrusion System	03/15/2016	\$1,264.12
455	Tyco Global Financial Solutions Total				\$3,093.87
456	Uline Inc	75198103	PD-Handgun Evidence Box	03/09/2016	\$82.61
457		75213627	Sportspark, Pks/Rec-Rack, Oil Dri, Foil, Stack Bins	03/10/2016	\$1,152.07
458		75327066	Pks/Rec,Sportspark-Cleaning Wipes, Shelf, Trash Can	03/15/2016	\$656.38
459		75368332	Swr-First Aid Kit, Cord Protectors, Cord Reel, Plasticware, Etc	03/16/2016	\$1,460.97
460		75469703	Sportspark-Shelving, Racks, Mop	03/21/2016	\$820.36
	Uline Inc Total				\$4,172.39
462	Ultra Play Systems Inc	92812-INV	Pks/Rec-Contour Benches, Trash Receptacles	03/18/2016	\$2,407.50
463	Ultra Play Systems Inc Total				\$2,407.50
464	University of Illinois	UFINU094	FD-Fire Service Vehicle Operator Online	03/11/2016	\$50.00
	University of Illinois Total				\$50.00
466	USA Blue Book	898753	WWTP,Wtr-pH Buffer, Thermometer, Bioindicator	03/15/2016	\$188.21
467	USA Blue Book Total				\$188.21
468	Utility Pipe Sales Co Inc	EV043885	Wtr-Hard Copper	03/11/2016	\$525.00
469	Utility Pipe Sales Co Inc Total				\$525.00
470	Valentine, Jennifer	030916	Tuition Reimb	03/09/2016	\$938.61
471	Valentine, Jennifer Total				\$938.61
472	Verizon Wireless	9762321539	Monthly Cell Phone Charges	03/18/2016	\$6,342.90
473	Verizon Wireless Total				\$6,342.90

	А	В	С	D	Е
474	Wal-Mart	1696	EMS-Comforter, Pillow, Sheet Set	03/23/2016	\$57.37
475		1832B	Strts,Wtr-Office Supplies	03/01/2016	\$17.29
476		3827	PD-Lithium Batteries	02/17/2016	\$7.98
477		4451	EMS/PD-Can Opener, Tide Simply	02/26/2016	\$13.42
478		4781	PD-Tide	03/01/2016	\$35.94
479		645	PD-Batteries PD-Batteries	03/07/2016	\$7.98
480		6453	Strts,Wtr-Tape Refills, Pilot Pen	02/15/2016	\$17.53
481		7063	PD-Refill Tape	03/09/2016	\$27.52
482		9259	Sportspark-Concession Supplies	03/08/2016	\$25.64
483		9564	PD-Drime Free Training Refreshments	03/10/2016	\$21.52
	Wal-Mart Total				\$232.19
485	Warning Lites of Southern Illinois LLC	4624	Strts-Stop/Slow Paddle, Speed Limit Signs,	03/16/2016	\$747.64
486		4647	Strts-Speed Signs, Lime Ahead Sign	03/18/2016	\$265.68
	Warning Lites of Southern Illinois LLC Total				\$1,013.32
488	Watson's Office City	12997-1	Wtr/Swr-Support Bars for Filing Cabinets	03/17/2016	\$82.50
	Watson's Office City Total				\$82.50
490	Weil-Lombardo Trailers Inc	10409	Pks/Rec-Ball Mount Reducer	03/16/2016	\$21.95
491		10469	Swr-Putty Tape	03/18/2016	\$16.71
	Weil-Lombardo Trailers Inc Total				\$38.66
493	White, Tawnya	5994, 5996	Pks/Rec-Kinder Gym/Tumbling	03/29/2016	\$940.80
	White, Tawnya Total				\$940.80
495	Winsupply O'Fallon IL Co	189837 00	Wtr-Male Adapter, Elbows	12/18/2015	\$610.22
496		192505 00	Wtr-Tap Ball Valve, Test Cock LF	03/08/2016	\$208.84
497		192604 00	Swr-Sewage Pump	03/08/2016	\$311.36
498		192651 00	Pks/Rec-CP Bathroom Urinal Repair	03/09/2016	\$32.97
	Winsupply O'Fallon IL Co Total				\$1,163.39
500	Wireless USA	241183	PD-Repair	03/03/2016	\$125.00
501		241634	PD/EMS-April 2016 Service Contract	03/22/2016	\$1,398.00
	Wireless USA Total				\$1,523.00
503	Wolf, Jason S	032816	Travel Reimb Request/ILEAS Live Fire CQB Training	03/28/2016	\$123.75
	Wolf, Jason S Total				\$123.75
505	Wood Bakery	28372	PD-Glaze Donuts	03/15/2016	\$7.80
506		28379	PD-Donuts for One Note Training	03/22/2016	\$15.60
	Wood Bakery Total				\$23.40
508	Grand Total				\$568,386.27